# Historical predecessors and current geographical possibilities of ethnic based territorial autonomies in the Carpathian Basin

Károly KOCSIS<sup>1</sup>

# Abstract

Despite the ethnic cleansings, deportations, forced assimilation, homogenization and partly due to the immigration of foreign-born population there is hardly any country in Europe which could be called ethnically homogeneous. This is particularly true in the case of the small "nation-states" of the Carpathian Basin (Hungary, Slovakia, Ukraine, Romania, Serbia etc). So, starting from the fact, that in ethnically diverse regions the territorial autonomies are one of the most effective tools of minority protection and conflict solution, and are safeguards for ensuring the cultural survival and protection of collective rights of national minorities, this paper tries to outline the geographic background of existing (and missing) territorial autonomies in Europe (1st part) and, in more details, the historical predecessors and the geographical possibilities of ethnic based territorial autonomies in the Carpathian Basin (2nd part). Although the emphasis is largely laid on the contemporary situation, there are important sections devoted to the historical development of the ethnic based territorial autonomies in this geographic work as well.

**Keywords:** ethnic based territorial autonomy, ethnic geography, administrative division, Carpathian Basin, Europe

# Introduction

The ideal of the builders of the 19<sup>th</sup> century nation states, the idea of *'one state – one nation' has not come into existence in* hardly *any of the European states* despite the ethnic cleansings, forced migrations, forced assimilation and partly as a result of the mass appearance of immigrants (e.g. "Gastarbeiter/guest workers", refugees). From among the present 703 million inhabitants of our continent, members of titular nations of the individual countries constitute only 85%, historic national and ethnic minorities constitute 10%, while the remaining 5% are immigrants with no

<sup>&</sup>lt;sup>1</sup> Director, Geographical Institute, Research Centre for Astronomy and Earth Sciences, Hungarian Academy of Sciences, H-1112 Budapest, Budaörsi út 45. E-mail: kocsis.karoly@csfk.mta.hu

citizenship. According to census data, from among the European states (except for the micro states) Poland, Portugal, Hungary, the Netherlands, the Czech Republic and Norway are the closest to the above mentioned nation state homogeneity, where more than 93% of the population count as members of the titular nation. From an ethnic-linguistic perspective (except for Belgium, Bosnia, Cyprus and Switzerland, as well as the micro states that all have unique ethnic-political backgrounds) the most heterogeneous ones are Spain, Latvia and Macedonia, since in their case the joint proportion of minorities exceed one third of the population.

Due to this significant and in some cases increasing *ethnic-linguistic di*versity, the fading of the memories of the second world war and the dissolution of the former Communist federal states the number and intensity of the *ethnic conflicts* within the states has increased since the 1960s. In the background of the conflicts a rigid rejection of the collective rights of minorities (including those related to autonomy) and, as a result, the *secessionist ambitions of the minorities* could be observed in most of the cases. Following the civil wars on the territories of the former Yugoslavia and the Soviet Union in the 1990s, efforts were made to settle such conflicts peacefully, via negotiations, moreover, in the case of certain western nation states that had earlier been strictly centralised, a *decentralization, and a* movement towards regional self-governance could be observed (BENEDIKTER, T. 2009). From among the states possessing solid democratic traditions, acknowledging territorial and cultural heterogeneity seeking to avoid conflict, primarily Italy, Spain, Belgium and the United Kingdom pursued the deepening of the various forms of regional power-sharing, the most common one of which, along with the system of federal and associated statehood, is autonomy. Autonomy can be of non-ethnic (regional territorial) and of ethnic nature. The status of Spain and that of some Italian autonomous regions not populated by minorities (e.g. Andalusia, Madrid, Sicily) stand as examples for the former one. The latter, the ethnic based autonomy (if ethnic-geographical conditions are met) may be territorial (e.g. South Tyrol, Åland Islands, Catalonia, Tatarstan) or local (administrative) and personal (cultural) (BENEDIKTER, T. 2009).

"A territorial autonomy is a geographically defined area, which differs from other sub-regions (like municipalities, federal states, etc.) in a specific country and has received special status with legislative and/or regulatory (administrative) powers" (ACKRÉN, M. 2009, p. 20). In the past such form of autonomy was considered to be the first step towards separation, a means to disintegrate existing states (PAN, C. and PFEIL, B.S. 2003). Today, based on positive international experiences, we believe that territorial autonomy is *the most developed asset of minority protection and the most modern form of internal self-governance,* which can be considered as a *compromise* between the given state (the titular nation) and the national minorities, which ensures autonomy – a fundamental human right – to the minorities and ensures the preservation of the territorial integrity and the intangibility of the borders to the state. In order to preserve the state's territorial integrity and to grant the minority collective rights (voluntarily or under compulsion), territorial autonomies have so far been realised in Europe *primarily on Scandinavian*, *Italian, Spanish and British territories and in Russia (Figure 1).* It is conspicuous, however, that on the territory of France, the ideal of the strongly centralised nation states, and on the territories of the ex-communist East-Central and South-Eastern European countries, such autonomies – because of the fear of the suspected secessionist endeavours of the minorities – could not be realised.

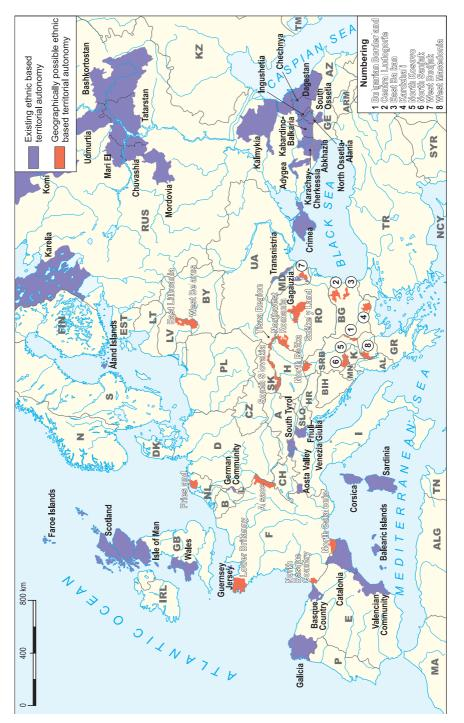
As shown by international experiences, an ethnic based territorial autonomy (disregarding the political conditions this time and concentrating on a pure ethnic-geographical aspect) can only be successful, where the ethnic area of the given minority is (more or less) contiguous and where the ethnic minority constitutes the absolute (demographic) majority (that is in the area the members of the titular nation represent a demographic minority). From this respect, in France Alsace (German speaking Alsatians), Lower Brittany (Bretons), the Northern Basque Country, Northern Catalonia/Roussillon and Corsica should have this form of self-governance. The same is true for some minorities living in the ex-communist countries (e.g. Poles in the joint border areas of Lithuania and Belarus, Turks in Bulgaria, Bulgarians in Serbia and in the Ukraine, Serbs in Northern Kosovo, Bosniaks/Muslims in the Serbian Sandjak area, and the Hungarians in the Carpathian Basin).

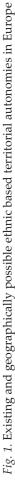
### Historical roots of the territorial autonomies in the Carpathian Basin

The *Carpathian Basin*, accommodating almost 29 million inhabitants, has a situation similar to the European average, since 84% of its inhabitants are members of the individual titular nation. From among the other inhabitants who count fundamentally as national-ethnic minorities, due to state borders drawn after the two world wars and due to migration processes, it is only the Hungarian minority (to be more precise, only two third of them) who possesses a settlement area which meets the prerequisites of a territorial autonomy. All other minorities basically fight for survival on linguistic islands and in diasporas, where the only possibility is to realise local or cultural autonomy.

## The period before 1918

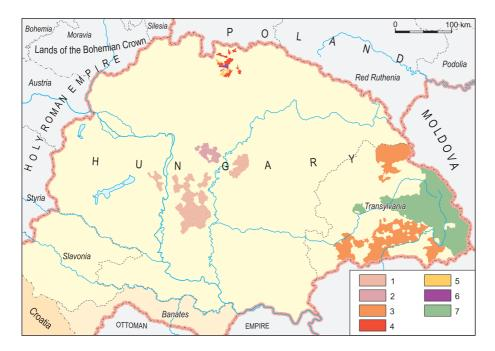
It is a little-known fact that the Carpathian Basin can be called the cradle of European territorial autonomies, where the individual regions and ethnic groups had a large scope of autonomy until the middle of the 19<sup>th</sup> century.





In the Carpathian Basin, *Croatia* – which had become part of the Hungarian Kingdom between 1091 and 1097 as a result of the military campaigns led by the Hungarian kings Saint Ladislaus I and Coloman I – had the longest (lasting almost 800 years) *regional territorial self-governance*, which preserved its territorial separatism, its self-governance in the form of a personal union as regulated by the pact of 1102 (Pacta conventa) between King Coloman and the Croatian aristocracy during the existence of the Hungarian-Croatian state. This territorial separatism and self-governance were also represented by the ban (viceroy) of Croatia-Dalmatia and Slavonia and their national assembly (sabor). *Slavonia* (Hung. *Tótország, Szlavónország*) between the Drava river and the Dinaric Ranges permanently became a part of Hungary at the beginning of the 11<sup>th</sup> century and the foundation of the *diocese of Zagreb* by Saint Ladislaus I in 1091, and was ruled as a duchy by heirs to the throne and other members of the royal family or the bans of Slavonia from the 12<sup>th</sup> century (*Figure 2*).

The different degrees of autonomies of Croatia and Slavonia decreased significantly after 1526 under the Habsburg rule and their territories were reduced to approximately to one third of their original size after the Ottoman



*Fig.* 2. Territorial autonomies in the countries of the Hungarian Crown (1500). – 1 = Cuman (Kun) seats; 2 = Jassic (Jász) seat (Jazygia); 3 = Saxon seats in Transylvania; 4 = Saxon 16 towns (pawned to Poland); 5 = Saxon 11 towns (in Hungarian Zips, Szepes, Spiš); 6 = "Sedes X lanceatorum"; 7 = Székely seats

(Turkish) invasion. Consequently and as a result of the large-scale migration the centre of the Croatian statehood (and the notion of Croatia) was pushed from the seaside to the northern, Slavonian territories near Zagreb, while the notion of Slavonia was pushed towards the east, to the territories between the Drava and Sava rivers, reconquered from the Ottoman Empire between 1684 and 1688 (Szabó, P.Z. 1945). After 1790 Slavonia is mentioned together with Croatia, as one of its parts. During the Hungarian revolution and war of independence in 1848, the constitutional law relations were discontinued to be only restored in 1868 with the Croato-Hungarian Compromise, which again recognised the *Kingdom of Croatia-Slavonia* as a part of the Holy Crown of Hungary with wide autonomy. This commonwealth of states, that is the territorial autonomy within the Hungarian state was terminated by the Croatian Parliament after the fall of the Austro–Hungarian Monarchy, on 29 October 1918 and it joined the new born state (Kingdom of Serbs, Croats and Slovenes, Yugoslavia) later, within the framework of which it could only enjoy the same degree of internal independence that had been established in the Croatian–Hungarian commonwealth of states significantly later (1939–1941, 1974–1991). In today's terms the self-governance of Croatia and Slavonia in the Hungarian state could formally be conceived as a regional territorial autonomy, however, with respect to the fact that the majority of their population was South Slav (until the middle of the 16<sup>th</sup> century almost the entire population was Catholic South Slav: Slavonian and Croatian), the internal independence of these territories can be understood as an ethnic based territorial autonomy.

Transylvania (Hung. Erdély, Rom. Ardeal, Germ. Siebenbürgen) frequently embodied the different degrees of regional territorial autonomy during the first millennium of the Hungarian statehood, primarily because of its large distance from the core area of the state (Esztergom, Buda, Visegrád, Székesfehérvár) and because of its unique geographical location (KRISTÓ GY. 2003). From the 11<sup>th</sup> century the representative of the Hungarian king, named mercurius princeps, and later voivode, ensured the province a regional territorial autonomy to varying degrees, always reflecting the strength of the central power. Following the battle of Mohács (1526) the voivodship of Transylvania became the main territory of the Eastern Hungarian Kingdom ruled by John Szapolyai (former voivode, now King John I). Later, as agreed in the Treaty of Speyer (1570), in the following century it ensured the survival of the concept of an independent Hungarian statehood (theoretically as an inalienable part of the Hungarian Kingdom) 'only' as a *principality*. From 1541 this Hungarian state, which counted as an Ottoman vassal, had an extraordinarily wide range of regional territorial autonomy, even a minimally suppressed sovereignty within the Ottoman Empire. This relative independence ceased to exist after expulsion of the Turks.

As a consequence of the Diploma Leopoldinum issued by Emperor Leopold I in 1691, Transylvania became a province of the Habsburg Empire as a country of the Hungarian Crown and with a Hungarian public law status, but with its own statehood as a principality, and as a *grand principality* after 1765. After this, Transylvania and Hungary were first legally reunited by Act 7 of the Law of 1848, and later, after the Austro–Hungarian Compromise by Act 18 of the Law of 1868. As a result of the latter one the relative territorial independence of Transylvania – which continued to exist within the Hungarian state from the Middle Ages – was permanently eliminated in accordance with the goals aimed to be achieved by the united Hungarian nation state.

In the Middle Ages, the Hungarian rulers granted collective self-governance rights prevailing over the whole community and confined to a certain territory, occasionally for periods of centuries to numerous ethnic communities and social groups who were settled on their estates in exchange for their military service. The majority of such privileges were equal to what today we define as *ethnic based territorial autonomies*. The document that is the first one granting such rights in Europe is the charter issued by Andrew II of Hungary in *1224 (Andreanum)*, which granted the *Transylvanian Saxons* territorial based collective rights (ÉRSZEGI, G. 204).

The autonomous region of the German settlers called Saxon was established in South Transylvania with its seat in Hermannstadt (Szeben, Sibiu) from the second half of the 12<sup>th</sup> century. The "Saxons" gradually settled in for the defence of the South Transylvanian border that had been under threat from the attacks of the regular heavy-armed Byzantine troops in the 12–14<sup>th</sup> century to replace the light cavalry Székely border guard population transplanted to Eastern Carpathians. Apart from the rights typical for territorial autonomies, the larger Saxon settlements were granted market and staple rights, which resulted in an accelerated urbanisation on their territories from the 14th century. The Saxon autonomy in Transylvania became territorially complete in 1486, when king Matthias Corvinus expanded their privileges included in the Andreanum to the entire Transylvanian Saxon ethnic territory (Königsboden, Nösnerland, Burzenland), thus establishing the autonomous territorial unit, "Saxonian University" (Universitas Saxonum) (Müller, G.E. 1928; HANZÓ, L. 1941). From the time of the Reformation, the Saxons did not only separate from their surroundings as regards their territory, but also their (Lutheran) confession. Their territorial autonomy ceased temporarily between 1785–1791 and 1852–1860, and finally permanently as a result of the public administration reform of 1876 (Act 33).

A territorial autonomy similar to the one of the Transylvanian Saxons' was enjoyed for longer than 600 years by the majority of the *Zipser Saxons* (*Germans*) settled from the 12<sup>th</sup> century to the feet of the High Tatra mountains into the valley of the rivers Poprad and Hernád (Hornád). Their privileges

were affirmed by Stephen V in *1271* and he also declared their territory to be a closed autonomous province, independent of the county, with Leutschau (Lőcse, Levoča) as its seat (*universitas seu provincia Saxonum de Scepus*) (FEKETE NAGY, A. 1934). Their customary law was affirmed and codified by Louis I (Great) in 1370 (Zipser Willkür). 13 out of the *24 towns of Zips* (Szepes, Spiš) were pawned to Poland in 1412 by King Sigismund, where their autonomy continued to exist until its 1770 (1772) reannexation (ŽUDEL, J. 1984). While the remaining 11 Saxon towns that were not pawned gradually came under the rule of the county, the ones who returned in 1770 – and were joined by Altlublau (Ólubló, Stara Lubovňa), Pudlein (Podolin, Podolinec) and Kniesen (Gnézda, Hniezdne) – could preserve their autonomy until as late as 1876 under the name Province of 16 Zips (Szepes, Spiš) towns.

In connection with the *Zips* area, one of Hungary's oldest autonomies, the '*Sedes X lanceatorum*' (county of the ten lance-bearers), needs to be mentioned. The privileges of its border guard inhabitants were affirmed by Béla IV in *1243* (FEKETE NAGY, A. 1934). From the 16<sup>th</sup> century the population of the territory had a Slovakian majority. Later, its more than six-century long autonomy ceased in 1802 when it was merged into the county of Zips (Szepes, Spiš).

In the 12<sup>th</sup> and 13<sup>th</sup> centuries there was a close correlation between the settling in of the above-mentioned Transylvanian Saxons and the migration of the border guard Székely population, and the subsequent creation of their autonomous territories, what later became Székely Land (Székelyföld, Szeklerland). The Székelys of Bihar County were settled over to the southern region of Transylvania in the 11<sup>th</sup> century, which they gradually had to leave because of the Saxons moving in to their territory in the 12<sup>th</sup> and 13<sup>th</sup> centuries in order to find their final homeland as the defenders of the eastern border in the Eastern Carpathians. In their new home, similarly to the Saxons, Cumans and Jassic people, they established territorial units (authorities), so-called "Seats" ("Szék" districts) with judicial, administrative and military scope in the 14–15th centuries (Szádeczky Kardoss, L. 1927; Endes, M. 1935). The privileged situation of the military society of the Székelys remained intact until the 16th century, for the restoration of which – after serious conflicts – the Transylvanian princes in need of the military force of the Székelys made several efforts after 1601 (Egyed, Á. 2006). The Székely territorial autonomy (similarly to other administrative units in a similar situation) was terminated and merged into the newly created counties of Csík, Háromszék, Maros-Torda and Udvarhely by the "county reform" of 1876 (Act 33) that aimed at establishing a modern, centralised Hungarian nation state after half a millennium of existence.

The foundations of the ethnic territorial autonomy of the *Cumans* (Kun people) invited into the country in the middle of the 13<sup>th</sup> century were laid down by the so-called Cuman laws (constitutional charters) issued by Ladislaus IV. (the Cuman) of Hungary in *1279* (BÁNKI-MOLNÁR, E. 2005). The

original clan organization of the Cumans settled in Central Hungary (*Little Cumania* in the Danube-Tisza Interfluve and *Greater Cumania*) was converted into a territorial organisation, into a seat-system, in the 15<sup>th</sup> century based on the Saxon model. The privileges of the *Jassic (Jász) people*, who settled in later, granted for similar military services, can be connected to their charters of 1323 and 1407 (GYÁRFÁS, I. 1870–1885). Their ethnic area along the Zagyva river (today *Jászság*, Jassic Land) became an autonomous administrative unit ("Seat") around 1480 (FODOR, F. 1942; PÁLÓCZI HORVÁTH, A. 1989). The Ottoman Power respected the local self-government of the Cumans and Jassic people during their authority (1541–1686), however, their autonomy was intermitted several times for different reasons under the Habsburg rule: 1702–1745 (selling), 1787–1790 and 1850–1860 (administrative rearrangement) (*Figure 3*).

The autonomous territory consisting of the – from the 17<sup>th</sup> century administratively more and more intertwined – Jassic and Cuman seats, the Jassic-Cuman District (Jászkun Kerület) with Jászberény as its seat, ceased to exist in 1876 when it was merged with the newly created Jász-Nagykun-Szolnok and Pest-Pilis-Solt-Kiskun county. The *Pechenegs* (Besenyők) who were settled

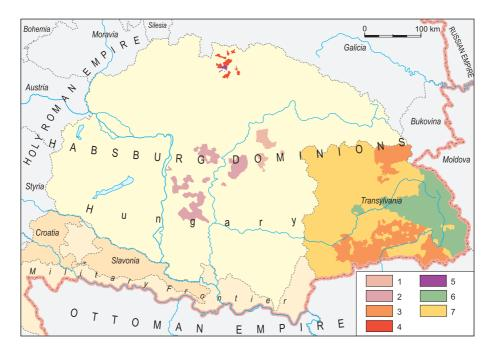


Fig. 3. Territorial autonomies in the countries of the Hungarian Crown (1780). – 1 = Hajdú District; 2 = Jassic-Cuman (Jászkun) District (Jazygia-Cumania); 3 = Saxon seats in Transylvania; 4 = Saxon 16 towns; 5 = "Sedes X lanceatorum"; 6 = Székely seats; 7 = counties of Transylvania

scattered in the country in the 12<sup>th</sup> and 13<sup>th</sup> centuries only had a territorial autonomy in the border area of Fejér and Tolna counties (*Sármellék* area), and even there only for a short period (1321–1352) (GYÖRFFY, GY. 1939).

The immigration of the *Romanians* (Vlachs, Rumanians) into the territory of the Hungarian Kingdom (mainly in the Southern Carpathians, Máramaros/Maramureş and in the Apuşeni Mountains), who differed from the great majority of the country's inhabitants both regarding their religious affiliation (Orthodox) and language (Romance), following the Mongol invasion (1241–42), became significant mainly from the 14<sup>th</sup> century (FEKETE NAGY, A. and MAKKAI L. 1941). In the 14<sup>th</sup> and 15<sup>th</sup> centuries under the rule of their heads (cneaz, vaida, boer), in the Fogaras/Făgăraş Land, Máramaros/Maramureş county, Hátszeg/Haţeg and Szörény/Severin district, they acquired a territorial self-governance to a certain degree. This Romanian autonomy, however, decayed because their leaders became nobles and because they turned Hungarian (and Catholic), and therefore it never reached the same levels as those of the Saxons' or the Székelys' (FEKETE NAGY, A. and MAKKAI, L. 1941).

The *Serbs*<sup>2</sup>, populating the devastated southern territories abandoned by the Hungarians in the 16<sup>th</sup> and 17<sup>th</sup> centuries, strove more and more overtly for territorial self-governance – beyond their self-government provided by their Orthodox Church. Beyond the privileges issued by Leopold I between 1690 and 1695, they already had a certain degree of territorial autonomy over the territories with a Serbian majority (Regiment of Petrovaradin, Illyrian section of the Banat General Command, Šajkaš district) in charge of the *Military Border* (Militär-Grenze) ruled from Vienna, between 1700 and 1873. The Serbian national congress in Temesvár (Timişoara) addressed a plea to Leopold II on 4 November *1790* about the Serbian territorial autonomy to be created on the territory of South Hungary, but it was rejected by the Emperor a few months later.

At the time of the 1848–49 Hungarian revolution and war of independence, after the Hungarian government had refused the Serbs' demand for a territorial autonomy, the Serbian national congress of Sremski Karlovci proclaimed the autonomous *Serbian Vojvodina* within the Austrian Empire on 13–15 May 1848, which would have included Bács-Bodrog county, the western part of the Banat, the Szerémség (Srem, Syrmia) and the south-eastern corner of Baranya. After the fall of the war of independence, on 18 November 1849, emperor Franz Joseph I created the province called the "*Serbian Vojvodina and Banat of Temesvár*" out of the parts of Bács (Bač), Torontál (Torontal), Temes (Timiş), Krassó (Caraş) and Szerém (Srem) counties that had a civil administration, and which he re-annexed to Hungary on 27 December 1860. The province,

<sup>&</sup>lt;sup>2</sup> The Serbs arrived in Hungary (mainly to the southern regions and along the Danube) in the largest numbers in 1690 following Leopold I's invitation, who, in exchange for their military service received them as a political nation (natio rasciana) with autonomy (CZOERNIG, K. 1857, pp. 157–158.).

which had a short life but encompassed large territories (nonetheless it was Serbian mostly in its name), did not satisfy the requests of the Serbs, since their nation only constituted a mere 20.4% out of the total population of 1.5 million, preceded by the Romanians (28%) and the Germans (24.5%) (HEGEDIŠ, A. and ČOBANOVIĆ, K. 1991).

The disappointed Serbs at the national congress in Sremski Karlovci on 2 April 1861 once again demanded the establishment of the *Serbian Vojvodina*, an autonomous province with Serbian as the only official language, however, this time the territories were adjusted in a way that they matched areas with an approximate Serbian majority (Szerémség/Srem, Western Banat and the southern half of Bácska/Bačka) (DORĐEVIĆ, J. 1861) (*Figure 4*).

In the same year, on 6–7 June 1861, the *Slovak* national congress in Turócszentmárton (Martin) also demanded an ethnic based territorial self-government based on Hungary's integrity for the *Upper Hungarian Slovak District* (KEMÉNY, G.G. 1952). The claimed Slovakian autonomous territory would have



Fig. 4. Claims of the largest national minorities of Hungary for ethnic based territorial autonomy (2<sup>nd</sup> half of the 19<sup>th</sup> century). – 1 = Croats, Bunjevci, Šokci; 2 = Hungarians; 3 = Romanians; 4 = Serbs; 5 = Slovaks; 6 = other ethnic groups; 7 = border of autonomous Croatia–Slavonia; 8 = border of Vojvodina claimed by Serbs (March 24, 1861); 9 = border of Upper Hungarian Slovak District claimed by Slovaks (June 7, 1861); 10 = border of autonomous Transylvania claimed by Romanians (since 1867)

comprised the counties with Slovak majorities and the Slovakian majority areas of the neighbouring counties and its borders would have adjusted to the Slovakian ethnic territories.

The concept of territorial autonomy adjusted to their ethnic areas did not become known among *Romanians* at this time. Their political struggles primarily concentrated on the *autonomy of Transylvania*, that had by the middle of the 17<sup>th</sup> century been populated by a Romanian majority (59.5% in 1850) (MESTER, M. 1936).

On 11 February 1867 the representatives of the different ethnic minorities promoted a bill that would have recognised six political nations within Hungary (Hungarian, Romanian, Serbian, Slovakian, Russian /Rusyn-Ruthenian/, German) and that would have demanded – among several other requests – the adjustment of the borders of the counties and electorates to the ethnic areas (Kemény, G.G. 1952). This latter proposal would have created a cluster of adjacent autonomous territories of the ethnic minorities on the peripheries of the country.

Following the Austro–Hungarian Compromise of 1867, Act 44 of the Law of 1868 (On the subject of the equal rights of the nationalities), the first law on national minorities of the world was, in fact, "a compromise between doctrinal liberalism, minority programmes aiming at domesticating the system of national autonomies and the supporters of a unitary Hungarian nation state" (Szász, Z. 1988). Similarly to the Hungarian government of 1848–49 and following the French nation state concept, the law only recognised the *existence of one and indivisible Hungarian (political) nation* in Hungary, irrespective of the ethnic and linguistic affiliation of its citizens (KATUS, L. 1993, 2002). Consequently the Hungarian state, which had a territorial autonomy within the Austro–Hungarian Monarchy (except for the *Croatian–Slavonian self-governance*), emphatically refused any ethnic based territorial autonomy requests initiated by its minorities, since these were viewed as a first step of their separation and thus as one of the gravest dangers threatening the country's territorial integrity.

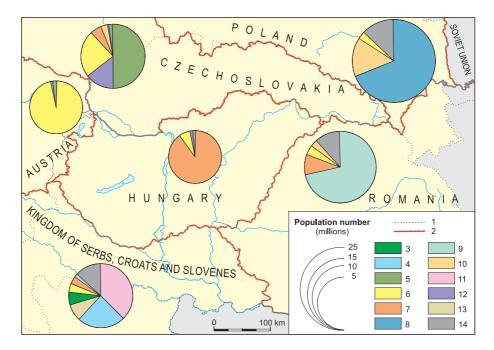
# The period between 1918 and 1945

After the First World War, during the Romanian, Serbian and Czech occupation of Hungary and at the times of a military and economic chaos, the representatives of the different national minorities proclaimed their separation from Hungary one after the other. Mihály Károlyi's government, who came into power as the result of the "Aster Revolution" (25–31 October 1918), made a historically *belated* attempt *to federalise* Hungary *on an ethnic-territorial basis* and to compromise with the national minorities in order to preserve its territorial integrity (SZARKA, L. 1990, 2008a). After failures to compromise with the Romanian and Slovakian national councils, the main emphasis was laid on retaining the smaller ethnic groups of the Hungarian territories not yet occupied by the Czech, Romanian and Serbian troops constantly advancing in November 1918. On 21 December 1918, the territorial autonomy of the Rusyns (Ruthenians) (Act 10) was enacted (the autonomous region called *"Ruska Krajna"* on the Ruthenian majority territories of Ung, Bereg, Ugocsa and Máramaros counties). The *Germans* were granted a similar right (Act 6) to establish a territorial autonomy on 28 January 1919 (KEMÉNY, G.G. 1952). The third nationality law of the Károlyi government on 11 March 1919 (Law 30 on the self-government of *Slovakia* –Slovenská Krajina) was completely anachronistic, since by that time the territory referred to by the law was under Czech military occupation and was de facto a part of new-born Czechoslovakia recognised by the Entente powers.

After the fall of the Hungarian Soviet Republic (1 August 1919), following an almost complete military occupation of the country, the *Treaty of Versailles* (*Trianon*) on 4 June 1920 confirmed with the means of the international law the dissolution of the historical Hungarian state territory that had started to dissolve as early as at the end of 1918. This resulted in annexing 67.1% of the country's almost 283 thousand square kilometres of territory and 33% of its ethnic Hungarian population to the neighbouring states (Lőĸkös, J. 2000). As a result, the ethnic homogeneity of the population, that is the proportion of the ethnic Hungarians living within the borders of the Hungarian state increased (from 54.6% in 1910 to 89.6% in 1920) and thus, because extended territories with non-Hungarian majorities were annexed to other countries, the question of the ethnic based territorial autonomy practically ceased to exist for the Hungarian state.

With the Treaties near Paris (1919–1920), the decision-makers created (along with Hungary and Austria that were also shrunk into small states with a nearly homogeneous population) *medium-sized*, but *multi-ethnic countries* (e.g. Czechoslovakia, Romania, Kingdom of Serbs, Croats and Slovenes [S.H.S.]) on the ruins of the large, multi-ethnic Austro–Hungarian Monarchy and the historical Hungarian state. The aggregate figure of the non-Germans and non-Hungarians was 57.1% in 1910 in the Monarchy that had 51.4 million inhabitants, while the joint proportions of the non-ruling nations and minorities in the new (and enlarged) states around 1921 were as follows: non-Czechs in Czechoslovakia: 49.8%, non-Romanians in Romania: 28.1%, non-Serbs in the Kingdom of S.H.S.: 62.3% (*Figure 5*).

The fact that about 20 million people with minority background were annexed to the states governed by the Czechs, Romanians and Serbs sheds light on the fact that the strategic, military and economic interests of the Entente and their allies surmounted the principle of people's self-governance, the ethnic principle, when drawing the borders of the aforementioned states (MACARTNEY, C.A. 1937).



*Fig. 5.* Ethnic structure of the population of the successor states of the Austro–Hungarian Monarchy (1921). – 1 = state border (1914); 2 = state border (1924); 3 = Bosniaks; 4 = Croats, Bunjevci, Šokci; 5 = Czechs; 6 = Germans; 7 = Hungarians; 8 = Poles; 9 = Romanians; 10 = Rusyns, Ukrainians; 11 = Serbs; 12 = Slovaks; 13 = Slovenes; 14 = other ethnic groups

When marking the new borders of the defeated Hungary, language boundaries (apart from the Croatian and Austrian neighbourhood) played no role whatsoever. The principle of ethnic self-governance was only important from the perspective of the decision-makers to the extent that they intended that as few non-Hungarians as possible should remain under Hungarian supremacy and that the vast majority of Slovaks, Romanians and South Slavs of the Carpathian Basin should become citizens of Czechoslovakia, Romania and the Kingdom of S.H.S. Beyond these principles it was the economic and military interests of the *neighbouring states* that determined the marking of the new Hungarian borderline: the plain regions populated primarily by ethnic Hungarians which played a decisive role in supplying the Slovakian, Ruthenian, Romanian and Serbian highland population with food (mainly bread-grain); the annexation of railroads that were of vital importance in the winners' communication among each other (avoiding Hungary); the creation of a state border that was aligned to natural objects (e.g. rivers, ridges) and was militarily defensible; marking the state border far away from the capital (e.g. Belgrade) (EDVI, I.A. and HALÁSZ, A. 1920). The "Hungarian issue" in the Carpathian Basin that played an important role after 1920 from the perspective of our current topic was born as a result of asserting these criteria in the course of the dictated peace in Trianon (the annexation of 3.3 million ethnic Hungarians and their homeland, among others the Székely Land and an almost homogeneous Hungarian ethnic territory in the width of 10–60 kilometres from Bratislava [Pozsony] to Subotica [Szabadka] among others).

The successor states, that united in the alliance called "Little Entente" in 1920–21 against the Hungarian revisionism, declared themselves to be unitary and indivisible nation states in their first constitutions and because of the fear of a disintegration of their multi-ethnic countries they denied the minorities' collective rights of any kind (primarily the ones related to an ethnic based territorial autonomy). As a result of their centralising, ethnically homogenising and assimilating policy, they started to rearrange the administrative territorial structure (province, county and district borders) inherited from the (mostly Hungarian) past in a way that the "unreliable" (mostly Hungarian) minorities should become (also numerical) minorities in the new administrative units everywhere (or at least wherever possible). Such ethnically manipulative administrative reform (that disjointed the Hungarian ethnic areas administratively) was enacted in Czechoslovakia in 1923 and 1927, in the Kingdom of S.H.S in 1923 and 1929, in Romania 1925 and later in 1938 (Kocsis, K. 1993, 2002; Molnár, J. 1992).

The leaders of Hungary and those of the Hungarian minorities of the successor states were hoping to solve the problem of the annexed Hungarian ethnic territories of the border regions primarily with a territorial revision (reannexation to Hungary), the change of the state borders, and, in the period between the two world wars there were even plans by Hungarians for an ethnic based (Hungarian) territorial autonomy (Rónai, A. 1937; Szvatkó, P. 1937; Bárdi, N. 2004; Molnár, M. 2009).

The wide-scope territorial autonomy promised to the "fellow-nations" in the centralised Czechoslovak and South Slav states was not realised between 1918 and 1938, in spite of the fierce political struggles of especially the Slovaks and the Croats. Although the *Rusyns* were not considered to be a fellow-nation by the Czechs, the new *Czechoslovakia* needed their territories from a strategic point of view, therefore, in the Treaty of Saint-Germain-en-Laye (10 September 1919), it even promised a wide-scope territorial autonomy to *Subcarpathia* (Podkarpatska Rus, today Transcarpathia in Ukraine) (Por, I. 2005). Czechoslovakia postponed the establishment of the *Slovakian and Rusyn territorial autonomies* (for two decades) until the last minute, until the October of 1938, after losing the German majority Sudetenland in the Munich Agreement on 29 September 1938, and later losing the Polish majority Zaolzie area in Czech Silesia on 2 October 1938.<sup>3</sup>

<sup>&</sup>lt;sup>3</sup> The autonomy of Slovakia was proclaimed in Žilina on 6 Oct. 1938, and the Prague government consented to appointing the government of the autonomous Subcarpathia on 11 Oct. 1938 (FEDINEC, Cs. 2002).

After the attainment of the Slovakian and Rusyn territorial autonomy, the annexation of the German- and Polish-majority territories to Germany and Poland – the unsuccessful Hungarian–Czechoslovak negotiations in Komárno (Komárom) – the First Vienna Award took place on 2 November 1938, where Czechoslovakia returned to Hungary a 11,927 square kilometres large territory inhabited predominantly by Hungarians (84.4%) that it had occupied in 1919. The Slovaks and the Rusyns, who were disappointed by the Czech in the course of their two-decade-long conflict over the question of autonomy, were not contented with a territorial autonomy any longer. In line with the aggressive foreign policy of Hitler's Germany that unleashed the world war with Germany's support, the independence of the Slovak Republic and Carpatho-Ukraine was proclaimed on 14 March 1939, which resulted in the dissolution of the Czecho-Slovak state, and, on the following day, the occupation of the remaining Czech parts of the country by the Nazi Germany (Fedinec, Cs. 2002). In the subsequent two weeks the 12,146 square kilometres large Carpatho-Ukrainian and eastern Slovakian territories (that were occupied by the Czechs in 1919) were reoccupied by the Hungarian Army and a Hungarian–Polish joint border was created (THIRRING, L. 1939).

The *Croats* lost their wide-scope territorial autonomy (Croatia–Slavonia) that they possessed in the Hungarian half of the Austro-Hungarian Monarchy (Transleithania, Hungarian Empire) in the Serbian ruled S.H.S. Kingdom which was founded on 1 December 1918. Consequently, they fought fiercely against the Serbian supremacy between the two world wars in order to regain their lost territorial autonomy and coequality (Сѕика, J. 1995). After the annexation ("Anschluß") of the neighbouring Austria by the Germans (12 March 1938), the dissolution of Czechoslovakia (14 March 1939) and the seizure of Albania by Italy (7 April 1939), on the eve of the second world war, in the last minute, the increasingly isolated regime in Belgrade managed to come to terms with the Croats (Cvetković-Maček Agreement, 24 August 1939) and granted them the autonomous Banate of Croatia (Banovina Hrvatska, 65,456 square kilometres, 4 million inhabitants) including also Dalmatia and West Herzegovina, which comprised 88% of the Croats of Yugoslavia. The Croats, who, after two decades of desperate political struggle, were bitterly disappointed with the coexistence with the Serbs, were no longer contented with the territorial autonomy, which they considered to be the first milestone on their way to a total independence.

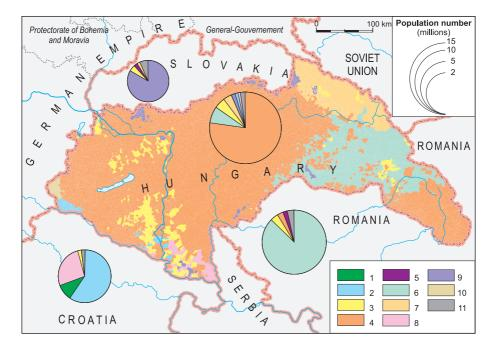
In the course of the second world war, after the occupation of France by the Germans and the seizure of Bessarabia by the Soviets (28 June 1940) a *casus belli* was created over the *issue of Transylvania* between the strategically weakened *Romania* and Hungary that regained some of its strength as a result of the territorial revisions. After the failure of the negotiations at Turnu Severin (16–24 August 1940), in order to avoid a war between Hungary and Romania, the Nazi Germany and Italy volunteered to arbitrate, which was accepted by both the Romanian and the Hungarian parties (Rónai, A. 1989). The *Second Vienna Award* compelled Romania to return a territory of 43,104 square kilometres ("Northern Transylvania") to Hungary from among the territories occupied in 1918–19 (THIRRING, G. 1940). As a result of the division of Transylvania, Hungary gained 2.6 million inhabitants (with almost 1.3 million non-Hungarians), while Romania kept a Transylvanian population of 3.3 million (with 1.1 million non-Romanians) (VARGA, E.Á. 1992).

On 27 March 1941, after the coup d'état overthrowing the pro-German Cvetković Government that had joined the Tripartite Pact, Hitler ordered the *occupation of Yugoslavia* with the involvement of its neighbours. On 6 April 1941 German and Italian troops started a relatively fast invasion of the politically extremely unstable country, which was officially terminated by the capitulation of the Yugoslav Army led by Serbs on 17 April. In the meantime, on 10 April, Ante Pavelić, the supreme leader (poglavnik) of the Croatian Ustasha movement, proclaimed in Zagreb the *Independent State of Croatia* (NDH),<sup>4</sup> which meant that Yugoslavia became dissolved. On the day when the Germans occupied the Srem, Banat and Serbia (11 April), the Hungarian troops entered Baranya and Bačka, regions with a relative Hungarian majority, which had been occupied by Serbian troops in 1918 and which now practically became a no man's land.

The Axis Powers divided the territory of the occupied Yugoslavia on 24 April 1941 at the Vienna conference. Hungary was allowed to keep the reannexed Bácska (Bačka) and Baranya, and was additionally given the Slovenian majority Prekmurje, that it lost in 1919, and the almost entirely ethnic Croatian Muraköz (Međimurje). This resulted in Hungary's regaining 11,475 square kilometres with a population of one million (39% Hungarian) from the former Yugoslavia (SCHNEIDER, Á. 1941; FOGARASI, Z. 1944).

As a result of the territorial revisions between 1938 and 1941, the *Kingdom of Hungary* succeeded in regaining 41.5% of its lost territories and this meant that its territory grew to 171,753 square kilometres and its population rose to 14.7 million. Together with the increase of the territory, 95.2% of the Carpathian Basin's 12 million Hungarians became residents within the Hungarian state, however, in exchange, the proportion of the minorities increased from 7.9% to 22.5% (equalling approximately 3.3 million inhabitants) between the censuses of 1931 and 1941 in Hungary (FOGARASI, Z. 1944) (*Figure 6*).

<sup>&</sup>lt;sup>4</sup> The territory of the Independent State of Croatia encompassed 102,725 square kilometres (and primarily included the historical Croatia-Slavonia, Bosnia-Herzegovina and parts of Dalmatia unoccupied by the Italians). Out of the total population of 5.6 million 52.5% were Roman Catholics (predominantly Croats), 32% Orthodox (Serbs) and 13% Muslims (Bosniaks) (KLEMENČIĆ, M. 1992).



*Fig.* 6. Ethnic structure of Hungary and her neighbours (1941). – 1 = Bosniaks; 2 = Croats, Bunjevci, Šokci; 3 = Germans; 4 = Hungarians; 5 = Jews; 6 = Romanians; 7 = Rusyns; 8 = Serbs; 9 = Slovaks; 10 = Slovenes; 11 = other ethnic groups

It was only the *Rusyn* minority who considered (due to historical and geographical reasons) to establish an ethnic based territorial autonomy (Voivodeship of Subcarpathia) within the Hungarian state. This was proposed by Prime Minister Pál Teleki as a legislative bill, however, he was later forced to withdraw it on 5 August 1940 because of internal political and military interests (FEDINEC, Cs. 2001). On the territory of the *Government of Subcarpathia*, administrative units independent of the Hungarian counties were created instead of an absolute autonomy, where Rusyn ("Hungaro-Russian") was declared the second official language after Hungarian (BOTLIK, J. 2005).

#### The period between 1945 and 1989

At the end of the Second World War, after the changes of state power, the territorial revisions between 1938 and 1941 were annulled. This was finalised from the Hungarian aspect on 10 February 1947 in the *Paris Peace Treaty*. During the war, the Czech-ruled *Czechoslovakia* was revived and *Yugoslavia* was

turned into a federal state in 1945 at the cost of ceasing the independence of Slovakia and Croatia. The Ukrainian (Rusyn)-majority *Transcarpathia* (formerly called Subcarpathia) was annexed to the *Soviet Union* as ruled in the Czechoslovak–Soviet agreement of 29 June 1945. The Hungarian–Romanian state border drawn in 1920 was resorted, and later the Romanian administration was restored in *Northern Transylvania*, which had become the subject of Soviet political blackmail and which had been under Soviet rule between 12–14 November 1944 and 9–13 March 1945 (VINCZE, G. 1994).

As a consequence of the changes of power, large-scale *forced migrations* took place. The *German* and *Hungarian* population in Czechoslovakia, Yugoslavia and Romania, decimated by evacuation, flight and blood-revenge were considered to be war culprits, the servants of the occupants and were looked upon as collectively guilty and thus their total or partial elimination (expulsion, deportation) began immediately, especially from the strategically important border areas (Kocsis, K. 1992, 1999).<sup>5</sup> Taking advantage of the "favourable" historical moment, to replace the Germans and the Hungarians, an organised colonisation of the *members* of the given country's *titular nation* – mainly embedded into the framework of agricultural reforms – began immediately, which resulted in a fundamental change in the ethnic structure of the (mainly borderland and urban) population, served national-social purposes and aimed at making any prospective Hungarian claims for territorial revision impossible (Kocsis, K. 1999).

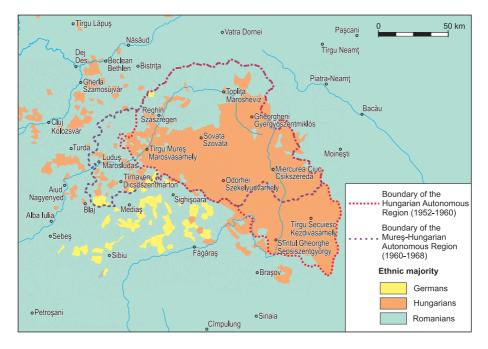
As a result of the general anti-minority atmosphere as well as the endeavours of the "mother-countries" to reach an ethnic concentration and homogeneity, there was a boost in the migration of minorities into their nation states, which caused a significant increase in the proportion of the titular nation in each country and, at the same time, a considerable ethnic "dilution", a mass mixture of the *autochthonous and allochthonous (new-comer) population* and hence an increase of the interethnic tension. In spite of the forced migrations, a *Hungarian minority of about 3 million* still remained on the territories of the countries neighbouring Hungary, half of whom lived in the borderland, and the settlement area of whom became ethnically more mixed, but theoretically still allowed for a potential realisation of an ethnic based territorial autonomy.

<sup>&</sup>lt;sup>5</sup> After 1944 about one million Germans "disappeared" (fled, were evacuated, deported or killed) from the Carpathian Basin: e.g. 336 thousand from Vojvodina and Croatia, 274 thousand from Transylvania (in broader sense), 255 thousand from Hungary and 120 thousand from Slovakia (KOCSIS, K. 1992; CZIBULKA, Z. *et al.* 2004). The number of Hungarians who fled, moved or were deported to the present territory of Hungary between 1944 and 1950 from the neighbouring countries is an estimated 230–300 thousand (STARK T. 1989; KOCSIS, K. 1992).

In the countries of the Carpathian Basin (except for Austria) under the influence (mostly military control) of the Soviet Union, *Soviet-type communist regimes* were forcefully created between 1945 and 1948, which made it impossible in the following decades to realise any ethnic based territorial autonomy. Independently from this, it should also be mentioned that Yugoslavia, reborn as a "federal people's republic" in 1945, ruled by Josip Broz Tito – as opposed to the centralised, Serbian-ruled Yugoslavia between the two world wars – guaranteed radically different life conditions to all non-Serbian ethnic groups of the state by practicing territorial decentralisation, maintaining an autonomy of Yugoslav republics, recognising and granting in principle the identity and equality of each South Slav nation (Croats, Macedonians, Montenegrins, Muslimans/Bosniaks, Serbs, Slovenes).

On 29 November 1945, at the time of the creation of the communist Yugoslavia, *Vojvodina* was granted the autonomous province status, which was promised as early as the national liberation war (in 1943). "Vojvodina" (called South Hungary or Délvidék/Southern Region until 1918) was granted a *regional autonomy* because of the historical past and ethnic diversity of this Central European territory and the strong regional identity of local Serbs. This, of course, did not mean that the minorities of Vojvodina (especially the 429 thousand Hungarians living there) could realise an ethnic based selfgovernance, since owing to the forced migrations, after 1945, the majority of Vojvodina's population was ethnic Serbian (1948: 50.6%, 2011: 66.8%). The regional autonomy itself could also be completely realised (almost up to the level of the self-governance of the Yugoslav member republics) after the new constitution of 21 February 1974 (STRUGAR, V. 1976).

In the Carpathian Basin an ethnic based territorial autonomy in the 20<sup>th</sup> century was realised only for a short period (between 1952 and 1960/68) in the middle of Romania. What the Soviet Union (that is Stalin, to be more precise) did not realise on the annexed Transcarpathia and what it did not expect Czechoslovakia to do, it requested (the non-Slavic and his 1941 and 1944 war opponent) Romania to do: the realisation of the Hungarian territorial autonomy (BOTTONI, S. 2008). The new Romanian constitution enacted on 24 September 1952 called into existence (acting upon Soviet order) the Hungarian Autonomous Region (MAT), an administrative unit comprising 13,550 square kilometres, with a seat in Târgu Mureş (Marosvásárhely), consisting of 10 rayons and 731 thousand (77% Hungarian) population. The territory of the region basically encompassed the historical Székely Land. The MAT included 565 thousand Hungarians, however, 63.7% of the Transylvanian Hungarian population (almost a million people) remained outside the borders of the MAT, whose minority right (exactly because of the existence of the MAT) were violated to greater and greater extents, and whose Hungarian language usage was repressed. The Romanian communist nation state increased the political pressure and



*Fig.* 7. Ethnic map of the Mureş-Hungarian Autonomous Region and its neighbourhood (Romania, 1966).

restricted the power of the MAT due to a decrease in the Soviet pressure following Stalin's death (1953), the Transylvanian Hungarian sympathy with the defeated Hungarian revolution and war of independence of 1956 and the Hungarian national solidarity reaching over the borders. On 24 December 1960, in the course of reorganising (and renaming) this administrative unit (*Mureş-Hungarian Autonomous Region/MMAT*), the southern rayons (Sfântu Gheorghe/ Sepsiszentgyörgy, Târgu Secuiesc/Kézdivásárhely with Hungarian majority population) were adjoined to the Braşov Region (absolutely dominated by Romanians) on alleged economic grounds, and, at the same time, rayons with a Romanian majority (Luduş/Marosludas and Târnăveni/Dicsőszentmárton) were annexed to the MMAT (ELEKES, T. 2011) (*Figure 7*).

This reorganisation did not only mean that the Romanian nation state altered the territory and ethnic composition<sup>6</sup> of the area in a way that was extremely disadvantageous for the Hungarians, but it also accelerated the

<sup>&</sup>lt;sup>6</sup> The proportion of Hungarians in the region, the territory of which changed because of the reorganisation at the end of 1960, decreased between the 1956 and the 1966 censuses from 77.3% to 60.2% (while the proportion of the Romanians rose from 20.1% to 36.8%).

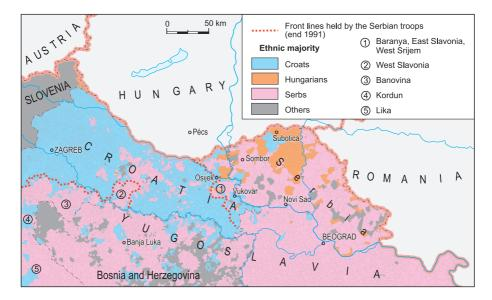
process of diminishing the institutional background of the Hungarian territorial autonomy, that had thus far had the effect of a "cultural greenhouse" (BOTTONI, S. 2008). The autonomous region (considered by many to be a mere ethno-political showroom, a Hungarian ghetto anyway), which was turned into a formal entity as one stage of the less and less concealed Romanian nation building policy aimed at an ethnic homogenisation, *was terminated* with the enactment of the law restoring the county system on 19 December 1968.

The federalist restructuring of Yugoslavia in reality, the shrinkage of the possibilities of defending Serbian interests directly, the decrease in the former Serbian dominance – especially after Tito's death (1980) – immensely increased the dissatisfaction of the Serbs, who were accustomed to their privileged situation. They were especially indignant about the fact that from among the territories that had unique ethnic or historical backgrounds, only the provinces of Kosovo and Vojvodina in Serbia were granted autonomy, whereas the Serbian-majority territories in Croatia (e.g. Krajina) were not. This was conceived as a great exasperation for the Serbs, considering themselves to winners of the war, but losers of the peace. As a result, there were fiercer and fiercer Serbian attacks on the constitution of 1974 from the middle of the 1980s. After artificially rousing the feeling of being threatened, under the leadership of Slobodan Milošević, an "*All-Serbian*" movement was started, as a result of which in the course of the so called "anti-bureaucratic revolution" serving the Serbian concentration of power, in 1988–89 the *autonomy of Vojvodina* and *Kosovo* was restricted to exist merely on paper (in fact it was *terminated*).

#### The period after 1989

In the former socialist countries of Europe, a political, economic and social transition (*change of regimes*, changing of the regime) began in 1989, in the course of which the demolition of the communist regime was started, and the foundations of the western-type parliamentary democracies and the market economy were laid. The most important milestones of this process were the free, multiparty parliamentary elections of 1990, which brought about the success of the parties with strong national (often nationalist) rhetoric (Weilguni, W. *et al.* 1991).

The events taking place in the countries of the former Soviet bloc, pointing in the direction of a change of regime and also fortifying each other (e.g. revolutions, multiparty elections, starting to change the political-economic system, endeavours of federal member-states to become independent) had a great impact on the political behaviour of the *Yugoslav* nations and nationalities. The formerly communist circles suddenly changed their internationalist guises into national ones and started a politics aimed at "saving the nations". The new Croatian constitution of 1990 recognised the Croats as the only titular nation and treated the former fellow nation, the Serbs, as a national minority



*Fig. 8.* Ethnic map of Pannonian areas of Croatia and the front lines (1991). – 1–5 = parts of the "Republic of Serbian Krajina"

and did not allow them (either) to establish an ethnic based territorial autonomy (SILBER, L. and LITTLE, A. 1995).

The outraged Croatian Serbs, manipulated by Serbia, after their referendum on the issue of autonomy on 30 September *1990*, proclaimed the *Serbian Autonomous Oblast of Krajina* (SAO Krajina) with its seat in Knin, within the territory of Croatia, belonging in those days to Yugoslavia. Along with the escalation of the Serbo-Croatian conflict into a war, the Serbs proclaimed their independence from Croatia and joined Serbia on 2 April 1991, and later on 19 December they proclaimed the independent *Republic of Serbian Krajina* (RSK) (DAKIĆ, M. 1994). The internationally unrecognised Serbian state formation encompassed more than a quarter (approximately 15,000 square kilometres) of the territory of Croatia including not only Krajina in a narrower sense (North Dalmatia, Lika, Kordun, Banovina/Banija having a Serbian majority population until then), but also certain western parts of Slavonia and areas along the Danube in Croatia (Baranya, West Srijem/Srem) (BALETIĆ, Z. et al. 1994) (*Figure 8*).<sup>7</sup>

As late as at the end of 1992, Croatia offered the Krajina Serbs the status of territorial autonomy (expanding to the districts/kotars of Glina and Knin), however, since by then the Serbs had this territory in their possession, they

<sup>&</sup>lt;sup>7</sup> The territory under Serbian control had 549,083 inhabitants (52.4% Serb, 37.1% Croatian) in 1991. According to the Serbian authorities of Krajina there were only 433,595 inhabitants (91% Serb, 7% Croatian) in the June of 1993 (Republika Srpska Krajina [specijalni prilog], Vojska [Beograd], Br.11. mart, 1994).

did not find this status satisfactory. The Croatian-Serbian frontline remained basically fixed until the beginning of May 1995, when the Croatian army first reoccupied the Okučani area in West Slavonia, then between 4 and 8 August the areas of North Dalmatia, Lika, Kordun and Banovina (Banija), from where more than 200,000 Serbs fled to Serbia, a small proportion of whom settled down in Baranya, East Slavonia and in West Srijem (that remained under UNO-Serbian control until 1998).<sup>8</sup> This put an end to the existence of the RSK and the ethnic area of the Croatian Serbs became completely decomposed because of the forced mass emigrations and thus their hope for a prospective ethnic based territorial autonomy diminished.

The Milošević regime in Serbia attempted to compensate the fact that it reduced the federal autonomies to have mere nominal statuses by "deconcentrating" the state power in a way that in 1991 districts (okrug) governed by leaders appointed by the prime minister were created (JORDAN, P. 2010). There were seven "okrugs" (districts directed from Belgrade) established in *Vojvodina* in a way that the Hungarian ethnic territory near the Tisza was subdivided into three parts (annexed to the districts of Novi Sad, Subotica and Kikinda). Incidentally, the same method was applied also with the ethnic area of the Muslims and Bosniaks in the Sanjak region. After the loss of Kosovo and the fall of Milošević, the Serbian governments gradually started to restore Vojvodina's autonomy that had been lost after 1988. The constitution of Vojvodina that has six official languages was enacted on 1 January 2010 and has been effective up to this day. Restoring the autonomy of the province that had a 2/3 Serbian majority following the 1995 mass Serbian influx also served though the interests of the Vojvodina Hungarians, who (the Democratic Fellowship of Vojvodina Hungarians, VMDK), nevertheless, had created a three-level self-governance model<sup>9</sup> that includes the ethnic based territorial autonomy in 1992 (GERENCSÉR, B. and JUHÁSZ, A. 2001; SURÁNYI, Z. 2001).

The Hungarian parties forming an electoral coalition continue to have as their aim to create – along with the personal self-government – a regional self-governance for the eight Hungarian-majority municipalities (opština) near the Tisza (*Hungarian Autonomous District*) (SURÁNYI, Z. 2001; GÁBRITY MOLNÁR, I. 2009). This prospective autonomous district, that would comprise almost 60% of the Vojvodina Hungarians, would have 327 thousand inhabitants, out

<sup>&</sup>lt;sup>8</sup> Due to migration and assimilation, the proportion of the Serbian population in Croatia dropped from 581,663 (12.2%) in 1991 to 186,633 (4.4%) in 2011.

<sup>&</sup>lt;sup>9</sup> According to the "Memorandum on the self-government of Hungarians living in the Republic of Serbia" worded at the congress of the VMDK in Kanjiža (Magyarkanizsa) (25 April 1992): 1. Personal self-government (with the Hungarian National Council as its executive body), 2. Territorial selfgovernance (partnership of the Hungarian-majority municipalities/opština: Hungarian Autonomous District), 3. Local self-government (self-government for the representation of Hungarian-majority settlements outside the ethnic bloc).

of which 53% would be Hungarians, 24.4% Serbs, 5.5% Bunjevci and Croats and 8% of unknown ethnicity (2002). The territorial autonomy has not yet been established, but a wide-scope cultural (personal) autonomy was created by the Vojvodina Hungarians mainly owing to the work of the Alliance of Vojvodina Hungarians (VMSZ) (GÁBRITY MOLNÁR, I. 2009; KORHECZ, T. 2009, 2010).

After the fall of communism the populous Hungarian minority communities established their independent (cultural and political) organisations not only in multi-ethnic Yugoslavia, but also on the territories of states considering themselves to be unitary nation-states, such as the present-day Ukraine, Slovakia and Romania. These organisations articulated their various self-governance and autonomy concepts almost immediately (Ríz, Á. 2000).

Transcarpathia was still a part of the Soviet Union, when in 1989 the *Hungarian Cultural Federation in Transcarpathia (KMKSZ)* expressed its commitment to creating a Hungarian autonomous district with its seat in Berehovo (Beregszász) (BOTLIK, J. and DUPKA, GY. 1993). At the same time, the autochthonous Slavic population of the region, the *Rusyns*<sup>10</sup> (to be more precise, the Society of Carpathian Rusyns), whose independent national existence was eliminated under the Soviet supremacy, started their seemingly hopeless struggle for the restoration of the autonomy that Transcarpathia (Carpatho-Ukraine) had enjoyed in 1938–39, and this evoked extremely heated debates even locally. At the referendum held on 1 December 1991 primarily on the issue of Ukraine's independence, the vast majority of the local population in Transcarpathia supported the special self-governance status of the region (78%), and, moreover, the foundation of the Hungarian Autonomous District in the *Rayon of Berehovo* (Beregszász) (81.4%). All this, however, had no political consequence, since Kiev (pressurized by nationalist forces) sternly rejected both endeavours (Osztapec, J. 2010).

The unity of the young Ukrainian nation state was declared by its constitution enacted on 28 June 1996, which was forced to acknowledge the existence of only the Autonomous Republic of Crimea (Krym) due to Russian pressure. Because of Ukraine's rejection of the ethnic based territorial autonomy, starting from 2000 KMKSZ has initiated the formation of a *Rayon of Tisza-region* (Tisza-melléki járás) with its seat in Berehovo (Beregszász), where the Hungarians would constitute the majority of the population (72%) in a way that it would also include three quarters of the Transcarpathian Hungarians. Only a prospective future Ukrainian administrative reform would potentially allow for the changing of the district borders that had been marked in the Soviet period and that have been unaltered in the past half a century, and even then on the condition that the ethnic perspectives are observed from a point of view that is favourable for Hungarians.

<sup>&</sup>lt;sup>10</sup> At the 2001 census only 0.8% of the Transcarpathian population (10,090 people) declared Rusyn ethnicity (in 1941 58.9%, 502 thousand Rusyn mother tongue).

The Hungarian parties *in Slovakia* proposed several autonomy concepts and drafts in the 1990s; the earliest (in 1991) and most articulated claim for a territorial autonomy was expressed by the *Coexistence-Együttélés* Political Movement. These endeavours reached their summit and were devoted a wide scope national publicity at the *Congress of Komárno* (Komárom) of the Hungarian members of Slovakian parliament and of the Hungarian mayors of Slovakia (8 January 1994) (Az önkormányzat... 1994; GERENCSÉR, B. and JUHÁSZ, A. 2001; MOLNÁR, M. 2009). The territorial autonomy draft presented and approved depicted two scenarios (one contiguous or three Hungarian-majority regions). Had the first scenario been realised, it would have resulted in creating a region of 8,245.3 square kilometres, adjacent to the Hungarian–Slovakian borders, with approximately 824 thousand (61.5% Hungarian) inhabitants (ORISKÓ, N. 1993; DURAY, M. *et al.* 1994; Kocsis, K. 2002).

The second scenario, as presented above, would have resulted in three Hungarian-majority regions: 1. In the west between Bratislava (Pozsony) and Šahy (Ipolyság) (525 thousand people, 63.1% Hungarian), 2. In the middle, between Šahy (Ipolyság) and Košice (Kassa) (239 thousand people, 54.2% Hungarian), 3. In the east (59 thousand people, 77.3% Hungarian). Both the Slovak politics and wide masses of the Slovak society reacted with plain rejection, sometimes even almost hysterically to the Hungarian plans concerning an ethnic based territorial autonomy and administrative reform (BAKKER, E. 1997; FAZEKAS, M. 2009).

Among the Slovaks (partly similarly to the Rusyns and Ukrainians), who had been fighting for their autonomy and independence under the Hungarian and the Czech supremacy for more than a century, the word "autonomy" meaning the endeavour to achieve an internal territorial self-governance, equals with the first milestone on the way to independence, an overt civic disloyalty and secessionism. Therefore, it did not come as a surprise that the Slovak Parliament in its Act 221/1996 "On Territorial and Administrative Division" enacted such – still effective – administrative order which represents the exact opposite of the conceptions of the Hungarian parties. The new region (kraj) and district (okres) borders completely partitioned the Hungarian ethnic area in South Slovakia in a way that Hungarians were in minority in almost all medium- and higher-level administrative units so that the Hungarians' endeavours to achieve territorial self-governance would be prevented (Kocsis, K. 2002; HAMBERGER, J. 2008; SZARKA, L. 2008b).

The Party of the Hungarian Coalition (MKP), that became a government party in 1998, gave up the idea of the ethnic based territorial autonomy under these new circumstances as a result of political negotiations, although initially it strove to reconsider the law of public administration referred to above. As opposed to the Coexistence-Együttélés draft mentioned above, they made vast allowances proposing the creation of a western *region* called "*Podunajsko/Dunamente (or Komárno/ Komárom)*" with 602 thousand inhabitants comprising a 55.2% Hungarian majority between Šamorín (Somorja) and Šahy (Ipolyság). The plan of this Hungarian majority region was considered "professionally unfounded" and "endangering the territorial integrity of the Slovak nation state", thus it was sternly rejected by the Slovak government (as well as by the nationalist parties of the opposition). Since then the apparently hopeless issue of the Hungarian territorial autonomy has receded in the Hungarian parties' politics, and the initiative was taken over by civil motions (Comorra Aula).

The largest Hungarian community beyond the borders of Hungary, with more than 1.6 million Transylvanian Hungarians at the time, founded a unified organisation for protecting their interests, called the *Democratic Union of Hungarians in Romania* (RMDSZ) at the end of the Romanian revolution, on 25 December 1989. By 1992 within this multi-faceted movement, a political stream articulately requesting Romania to grant minority rights, overtly demanding autonomy and relying on favourable effects of exercising pressure from abroad came into prominence, which was also reflected in requesting autonomy and a minority law (BÁRDI, N. 2008). This was when the first three-step autonomy models were drafted, which included the demand for a territorial autonomy (the "Region of the Hungarian National Community" based on the free partnership of the local Hungarian-majority self-governments) (CSAPÓ, I.J. 2003; GERENCSÉR, B. and JUHÁSZ, A. 2001; BOGNÁR, Z.).

By 1996, there were two wings within the RMDSZ, that in the meantime became a governing party: the "moderate" wing considered the process of arriving at an autonomy to be a longer one, as opposed to the "more radical" ("autonomist") wing. By 2003, the inner conflicts between the two wings led to the foundation of the civil organisation Hungarian National Council of Transylvania (EMNT), and with a similar goal, but primarily with the Székely Land in focus, the "Székely National Council (SZNT) by the prominent figures of the "more radical" wing.<sup>11</sup> The statute of the autonomy of the Székely Land elaborated on in 2003 by the SZNT was emphatically rejected by the Romanian Chamber of Deputies and the Senate. The modified bill on the autonomy of the Székely Land was introduced in 2005, by the RMDSZ, as a member of the government, but it was rejected by the Romanian Chamber of Deputies after a few months, and by the Senate on 25 September 2012. The bill proposed the "Székely Land Autonomous Region" to be a region encompassing 9,980 square kilometres, with a total population of 809 thousand of which 76% Hungarians. The planned autonomous region would primarily have included the today's counties of Harghita (Hargita) and Covasna (Kovászna) and the south-eastern part of Mureş (Maros) county.

<sup>&</sup>lt;sup>11</sup> The MNT, fighting for the territorial autonomy overtly and striving to reach results quickly was founded on 25 April 2003 in Odorheiu Secuiesc (Székelyudvarhely), while the SZNT was founded on 16 October 2003 in Sfântu Gheorghe (Sepsiszentgyörgy). Former members of the RMDSZ founded the Hungarian Civic Party in 2008 and the Hungarian People's Party of Transylvania in 2011.

It is a little-known fact in connection with the autonomy struggles of the Transylvanian Hungarians that the EMNT supported the elaboration of a plan of a *Hungarian autonomous region* in *Northwest Romania (Partium region)* (SZILÁGYI, F. and CSOMORTÁNYI, I. 2010). There have been several plans prepared for the region inhabited by a Hungarian–Romanian mixed population adjacent to the Hungarian border that has been considered by Romanians as a potential irredentist danger. The plan encompassing the largest territory would accommodate 349 thousand people (191 thousand, 54.5% Hungarian and 130 thousand, 37.1% Romanian) and would also include the city Satu Mare (Szatmárnémeti) and towns Carei (Nagykároly), Şimleu Silvaniei (Szilágysomlyó) and Marghita (Margitta). This plan has not become known by the Romanian public. For the time being, the Hungarians in Northwest Romania are getting accustomed to the idea that they might achieve a territorial autonomy on their homeland.

As a consequence of the series of failures regarding plans on territorial autonomy, the RMDSZ proposed the creation of a region uniting the counties Mureş (Maros), Harghita (Hargita) and Covasna (Kovászna) by restructuring the development regions planned in 1998 before the 2007 EU elections (Csutak, I. 2007; SzILÁGYI, F. 2010). This proposal for restructuring the administration of Romania was kept up until the negotiations with the president's committee of professional experts in 2010 (15 regions, one of them with a Hungarian majority).

Based on the failures of the autonomy struggles of the Hungarian minorities in Romania, Slovakia and Ukraine, it can be argued that both the titular nations and the Hungarian parties should change their approach. The Romanian, Slovakian and Ukrainian decision-makers should see the reasons and understand that a territorial autonomy is not an attack on sovereignty and does not necessarily lead to a separation, but, on the contrary, if it operates successfully, it can be a form of integration and an effective means of overcoming conflicts. Simultaneously Hungarian minority politicians, who are at the moment seriously divided, should realise that autonomy is not a magic potion and it cannot be reached by unilateral declarations, but there should be (among others) a unity of action towards the titular nations, and at the same time, an atmosphere of trust has to be created, and all this takes a long time, patience and political wisdom (SALAT L. 2004).

# The current geographical possibilities of ethnic based territorial autonomies in the Carpathian Basin

Beyond the necessary political conditions, historical traditions and lucky circumstances<sup>12</sup>, some ethnic and geographical-demographical conditions, as proposed above, need to be met (the minority should outnumber the titular state majority;

<sup>&</sup>lt;sup>12</sup> See Ghai, Y. 2002.



Fig. 9. Geographically possible ethnic based territorial autonomies in the Carpathian Basin.
– 1 = Bosniaks, Muslims by ethnicity; 2 = Croats, Bunjevci, Šokci; 3 = Czechs; 4 = Germans, German speaking Austrians; 5 = Hungarians; 6 = Poles; 7 = Romanians; 8 = Romani people; 9 = Serbs; 10 = Slovaks; 11 = Slovenes; 12 = Ukrainians; 13 = other ethnic groups

the settlement area should be relatively contiguous and large enough as well as economically sustainable) in order to reach ethnic based territorial autonomies (or at least regional associations of local self-governments with the minority in majority). These latter conditions are only met in the *ethnic territories of the Hungarians in Slovakia, Transcarpathia, Transylvania and Vojvodina* mentioned in the previous chapter (*Figure 9*). Although a century ago there used to be several hundred thousand German and Serbian minority inhabitants in the Carpathian Basin, due to the forced emigrations (for the Germans 1944–50 and the Serbs 1991–95), the territorial autonomy is no longer accomplishable for them.

During the last century on today's territory of *Slovakia*, the number and the proportion of people declaring Hungarian ethnicity (or mother tongue) has continuously decreased due to the forced migrations, assimilation processes and the anti-Hungarian climate of opinion connected to the building of the Czechoslovak (then, from 1993 the Slovak) nation state.<sup>13</sup> In spite of this, the vast majority of the Hungarians still constitute a more or less contiguous

<sup>&</sup>lt;sup>13</sup> Hungarians on the present-day territory of Slovakia (m: mother tongue; e: ethnicity): in 1910 880,851 (m), in 1930 585,434 (e), in 1991 567,296 (e), in 2011 458,467 (e).

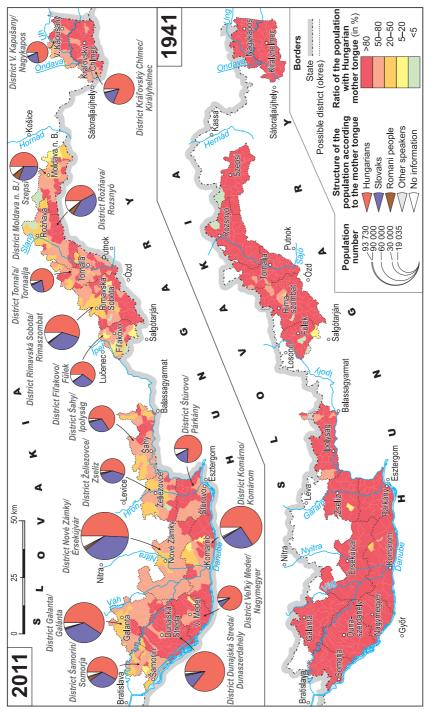
|      | Total population | pulation Hungarians | Slovaks           |        | Roma Others | Hungarians Slovaks Roma | Slovaks           | Roma    | Others |
|------|------------------|---------------------|-------------------|--------|-------------|-------------------------|-------------------|---------|--------|
| rear |                  | Populatio           | Population number |        |             |                         | Ratio in per cent | er cent |        |
| 1941 | 571,198          | 545,481             | 18,854            | 3,433  | 3,430       | 95.5                    | 3.3               | 0.6     | 0.6    |
| 2001 | 681,148          | 473,912             | 184,556           | 10,142 | 12,538      | 69.6                    | 27.1              | 1.5     | 1.8    |
| 2011 | 680, 493         | 432,445             | 189,719           | 11,196 | 47,133      | 63.5                    | 27.9              | 1.6     | 7.0    |

settlement area in the southern regions of the country, near the Hungarian border, where there was a native Hungarian-speaking majority in 414 towns and villages in 2011. Since the conspicuously anti-Hungarian administrative reforms (1960, 1996), only two (Komárno and Dunajská Streda) of the present 79 districts of Slovakia retained their Hungarian majority. Should natural hinterlands (catchment areas), historical traditions and ethnic relations be considered, there could be 16 districts created in Slovakia with a Hungarian-speaking majority population (Міснміак, D. 2006; Halás, M. and Klapka, P. 2012) (Figure 10).

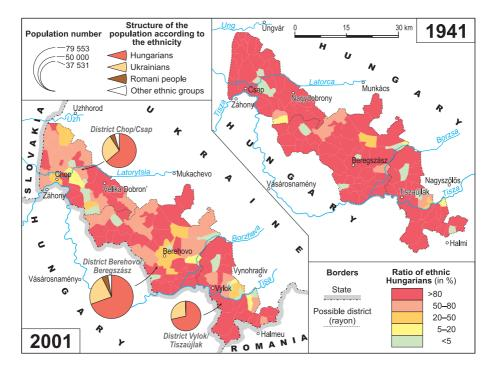
All the seats of these possible districts used to be district or county seats in the past century (Kocsis, K. 2002). Out of the districts lining up near the Slovakian-Hungarian border, 9 in the west, 5 in the middle and 2 in the east could constitute an association ("Autonomous *Region of South Slovakia"*), the total population of which would exceed 680 thousand; according to the mother tongue 63.5% (432 thousand) would be Hungarian, 27.9% (190 thousand) Slovak, and 1.6% (11 thousand) Roma (Table 1).

Only 15% of the Hungarians would remain outside this imaginary region, the majority of whom live in Bratislava and in the towns of the Slovakian-Hungarian linguistic boundary that used to have a Hungarian majority until 1945, and since then predominantly a Slovakian majority (Senec, Šaľa, Levice, Lučenec, Košice).

In spite of the emigrations in the past half century, the number of Hungarians in *Transcarpathia* (Ukraine) has not decreased dramatically (1959: 146 thousand, 1979: 158 thousand, 2001: 152 thousand). Out of the 13 rayons of the region there is a Hungarian majority in the rayon of Berehovo (Beregszász) only, constituted by (including the town of Berehovo/Beregszász) a mere 35.6% of the Transcarpathian Hungarians. It would be necessary to reconsider the district borders that had been unchanged for the past 60 years in a way that natural hinterlands and ethnic scenes are considered; thus in the ethnic territory of the Hungarian minority adjacent to the Hungarian–Ukrainian border it would be reasonable to detach a rayon of Čop (Csap) with 49 thousand inhabitants







*Fig. 11.* Ratio of the Hungarians on the territory of the geographically possible Autonomous District of Tisza Region (Prytysianska) in Ukraine (1941, 2001)

from the actual district of Uzhhorod (Ungvár), and a *rayon of Vylok* (*Tiszaújlak*) with 38 thousand inhabitants from today's rayon of Vynohradiv (Nagyszőlős) (*Figure 11*).<sup>14</sup> The three new districts formed this way would have an absolute Hungarian majority and they could join to create an association ("*Autonomous District of Tisza Region*", *Prytysianska*), the total population of which would exceed 165 thousand, with 68.2% of Hungarian, 25.5% of Ukrainian, 3.9% of Roma and 1.7% of Russian ethnicity (*Table 2*).

Only one quarter of the Transcarpathian Hungarians would remain outside these rayons, especially in the towns near the Hungarian–Ukrainian linguistic boundary (Uzhhorod, Mukačevo, Vynohradiv) and in the Upper Tisza Valley.

<sup>&</sup>lt;sup>14</sup> The number of inhabitants in these imagined rayons would exceed the population number of today's rayons of Velykyy Bereznyi, Perechyn and Volovets. The new rayons created this way along the Hungarian–Ukrainian border would be: rayon of Čop (Csap) (48,907 inhabitants, 63.7% Hungarian, 27.1% Ukrainian); rayon of Berehovo (Beregszász) (79,553 inhabitants, 69.4% Hungarian, 23.3% Ukrainian); rayon of Vylok (Tiszaújlak) (37,531 inhabitants, 71.4% Hungarian, 28.1% Ukrainian).

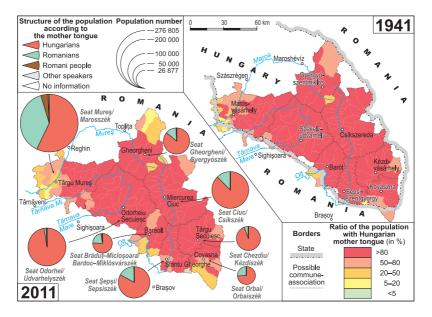
|            |      |               |                   |                | (1941 - 2001) | (100)    |              |             |  |                        |             |
|------------|------|---------------|-------------------|----------------|---------------|----------|--------------|-------------|--|------------------------|-------------|
| Total      | _    | Hunga-        | Ukrai-            | Russians       | Poma          | Othare   | Hunga-       | Ukrai-      | Russiane   | Poma                   | Roma Othere |
| population | ion  | rians         | nians             | CITRICCIAL     |               | CILICID  | rians        | nians       |  | INUITION               | CHICLE      |
|            |      | <u>с</u>      | Population number | number         |               |          |              | Ra          | Ratio in per cent  |                        |             |
| 123,758    | 58   | 113,466       | 8,375             | I              | 47            | 1,870    | 91.7         | 6.8         | I  | 0.0                    | 1.5         |
| 169,275    | 75   | 115,211       | 42,884            | 4,648          | 4,900         | 1,632    | 68.1         | 25.3        | 2.7  | 2.9                    | 0.4         |
| 165,991    | 91   | 113,175       | 42,377            | 2,850          | 6,497         | 3,657    | 68.2         | 25.5        | 1.7  | 3.9                    | 0.7         |
| Mother t   | ongu | ie (1941) and | l ethnicity (     | (1989, 2001) d | data of the   | Hungaria | n (1941), Sc | viet (1989) | ources: Mother tongue (1941) and ethnicity (1989, 2001) data of the Hungarian (1941), Soviet (1989) and Ukrainian (2001) popula- | an (2001) <sub>1</sub> | opula-      |
|            |      |               |                   |                |               |          |              |             |  |                        |             |

tion censuses

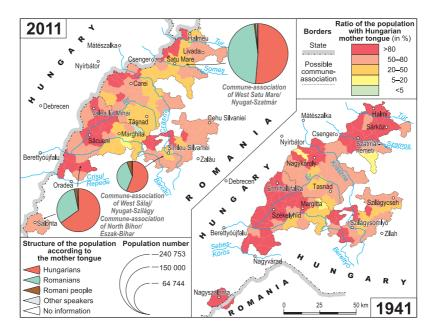
Almost all the Hungarians of *Romania* lived on the territories belonging to Hungary until 1918, in *Transylvania* in the broader sense, where their number rapidly decreased in the past almost four decades – primarily because of the accelerated rate of emigration (1977: 1.7 million, 2002: 1.4 million and 2011: 1.2 million ethnic Hungarians). Presently approximately half of the Transylvanian Hungarians live in the Székely Land, almost one fifth live in Northwest Romania (Partium or Crişana-Maramureş), while one third struggles for ethnic survival in enclaves, diasporas. Since the administrative reform of 1968, out of the 16 counties of Transylvania only two, Harghita and Covasna, had a Hungarian majority.

In 2011 out of the present 1,192 Transylvanian cities, towns and communes 214 had a Hungarian majority. From among the territories populated by minorities in the Carpathian Basin a possibility of an ethnic based territorial self-governance seems to be the most obvious in the Transylvanian Székely Land if we consider the ethnic, economic and historical background. The Hungarian (Székely) population living there enjoyed territorial autonomy from the 14<sup>th</sup> century until 1876 (and from 1952 to 1960/68). The dominantly Hungarian ethnic nature of the historic-ethnic region called Székely Land has remained intact from the 13<sup>th</sup> century up to recently. Without changing the boundaries of the municipalities, communes, reconsidering the catchment areas, the ethnic structure and the historical background, it would be possible to join the Hungarian-majority towns and communes of the counties of Harghita, Covasna and Mureş to create a self-governance region ("Autonomous Region of Székely Land"), which would be home to 750 thousand (76.5% Hungarianspeaking and 21.5% Romanian-speaking) inhabitants (Figure 12, Table 3).

As opposed to the historical Székely seats (Székely Land) existing until 1876, this territory would not include the Romanian-majority areas of Buzău and Becaş, Toplița and its environs, while



*Fig. 12.* Ratio of the Hungarians on the territory of the geographically possible Autonomous Region of Székely Land (1941, 2011)



*Fig. 13.* Ratio of the Hungarians on the territory of the geographically possible Autonomous District of Northwest Romania (Partium) (1941, 2011)

| 3. Eth              | nic structur |                        | n on the terr     | itory of the po | ssible "Autom | omous Region of | <sup>c</sup> Székely Land" | in Romania ( | 1941–2011) |
|---------------------|--------------|------------------------|-------------------|-----------------|---------------|-----------------|----------------------------|--------------|------------|
| Total population    | lo           | ר Hungarians Romanians | Romania           | ns Roma         | Others        | Hungarians      | Romanians                  | Roma         | Others     |
|                     |              | Populati               | Population number |                 |               |                 | Ratio in per cent          | er cent      |            |
| 615,945             |              | 558,911                | 43,592            | ∞               | 13,434        | 90.7            | 7.1                        | 0.0          | 2.2        |
| 806,153             | ~~           | 618,753                | 173,865           | 5 12,367        | , 1,168       | 76.8            | 21.6                       | 1.5          | 0.1        |
| 750,117             |              | 573,724                | 161,357           | 7 12,571        | 2,465         | 76.5            | 21.5                       | 1.7          | 0.3        |
| Total<br>population |              | Hunga-                 | Roma-<br>nians    | Roma            | Others        | Hunga-<br>rians | Roma-<br>nians             | Roma         | Others     |
|                     |              | Populat                | Population number | 2               |               |                 | Ratio in per cent          | er cent      |            |
| 430,790             |              | 324,945                | 92,839            | 2,275           | 10,731        | 75.4            | 21.6                       | 0.5          | 2.5        |
| 470,046             |              | 257,758 1              | 196,508           | 8,656           | 7,124         | 54.9            | 41.8                       | 1.8          | 1.5        |
| 429,528             |              | 240,671 1              | 176,336           | 8,012           | 4,509         | 56.0            | 41.1                       | 1.9          | 1.0        |

the adjacent Hungarian-majority communes (outside the historical Székely Land) could be incorporated.

In the north-western part of Romania, in the so called Partium (Crişana-Maramureş) region, on the territories of the counties of Bihor, Satu Mare and Sălaj, an association of 86 (mostly Hungarian majority) towns and communes ("Autonomous District of Partium") would be conceivable based on the catchment area of towns and the prevailing ethnic pattern, where 430 thousand (56% Hungarian-speaking, 41.1% Romanian-speaking and 1.9% Roma-speaking) inhabitants could enjoy a territory based self-governance (Figure 13, Table 4).

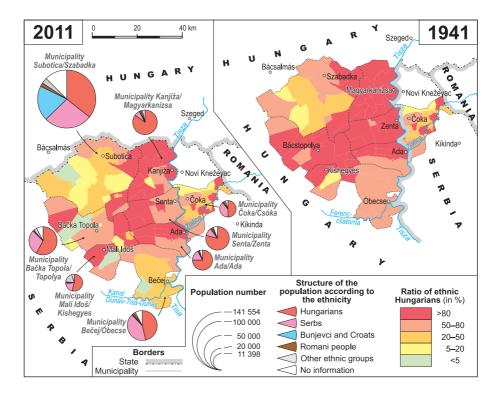
This region would approximately coincide with the joint territory of the electoral districts of Chamber of Deputies in which a Hungarian party (RMDSZ) won the majority of the votes on 9 December 2012. One third of the Transylvanian Hungarians would remain outside the above mentioned territories, mainly in cities (e.g. in Cluj-Napoca/Kolozsvár 49 thousand, Oradea/Nagyvárad 46 thousand, Braşov/Brassó 16 thousand, Timişoara/ Temesvár 15 thousand, Baia Mare/Nagybánya 14 thou-

*Sources*: Mother tongue data of the Hungarian (1941) and Romanian (2002, 2011) population censuses.

sand) and in the Transylvanian basin, where an autonomy based on a local and personal principle could help preserve their ethnic identity.

Almost all the Hungarians of *Serbia* (251 thousand people) live on the territory of the *Vojvodina Autonomous Province*, where they are in majority in eight municipalities. These administrative units, located near the Hungarian–Serbian border and the Tisa, in the hinterland of the cities of Subotica/Szabadka and Senta/Zenta, could voluntarily join to form an *"Autonomous District of North Bačka"* with 301 inhabitants, 50.4% of whom would be Hungarians, 25.8% Serbs and 9.5% Bunjevci and Croats (*Figure 14, Table 5*).

Although 40% of the Vojvodina Hungarians (100 thousand people) would remain outside this territory, their already existing cultural autonomy (based on a personal principle) and their national minority self-government organisation, the National Council of the Vojvodina Hungarians would continue to support the preservation of their national identity.



*Fig. 14.* Ratio of the Hungarians on the territory of the geographically possible Autonomous District of North Bačka (Potisje) (1941, 2011)

|        |                     | -                 |                   | (1941–2011)         | -2011)     |  |                   |                     |         |
|--------|---------------------|-------------------|-------------------|---------------------|------------|--|-------------------|---------------------|---------|
| Year   | Total<br>population | Hungarians        | Serbs             | Bunjevci,<br>Croats | Others     | Hungarians   | Serbs             | Bunjevci,<br>Croats | Others  |
|        |                     | Popul             | Population number |                     |            |  | Ratio in per cent | er cent             |         |
| 1941   | 327,028             | 241,998           | 32,908            | 37,658              | 14,464     | 74.0   | 10.1              | 11.5                | 4.4     |
| 2002   |                     | 173,279           | 79,774            | 34,540              | 70,524     | 53.0   | 24.4              | 10.6                | 12.0    |
| 2011   | 301,305             | 151,999           | 77,679            | 28,678              | 42,949     | 50.4   | 25.8              | 9.5                 | 14.3    |
| Source |                     | ue (1941) and eth | micity (2002, 2   | 2011) data of ti    | he Hungari | ngue (1941) and ethnicity (2002, 2011) data of the Hungarian (1941) and Serbian (2002, 2011) population cen- | rbian (2002, 3    | 2011) populati      | on cen- |
| suses. |                     |                   |                   |                     |            |  |                   |                     |         |

Table 5. Ethnic structure of the population on the territory of the possible "Autonomous District of North Bačka (Potisie)" in Serbia

# Conclusion

The territorial autonomies as the most effective tools of minority protection and the most modern forms of internal self-governance of minorities that have been created in the past decades one after the other, all over the world, do not count as novelties on the historical territory of Hungary, in the Carpathian Basin. The Hungarian rulers granted such territorial self-governance in exchange for military service to different ethnic groups (e.g. Saxons, Székelys, Romanians, Cumans, Jassic people and Serbs) from the 13<sup>th</sup> century, the majority of which remained in existence until the second half of the 19<sup>th</sup> century.

By the end of the 18<sup>th</sup> century, the birth of the modern nations and nationalism and by Joseph II's Germanizing enlightened absolutism, the proportion of ethnic minorities reached 2/3 of the country's population (while until the end of the 15th century only one third of inhabitants were non-Hungarians) due to reasons related to demographic processes and wars that were basically reshaping the ethnic structure of the country from the end of the Middle Ages. Due to the increasing growth of their demographic weight, their political consciousness and their nationalism brought partly about by the Hungarian nationalism (but also further provoked by the Habsburg Empire), the national minorities started to claim the recognition and implementation of their existence as independent political nations and their ethnic based territorial autonomies more and more articulated from the middle of the 19<sup>th</sup> century.

The Hungarian state, following the *Austro–Hungarian Compromise* (1867), was granted *internal self-governance* within the Austro–Hungarian Monarchy, however, *Hungary denied the same right from the national minorities* (except for the Croats) living on its territory. The reason for this denial was the same as in the case of all

other countries aiming to build an ethnically-politically unitary nation state: a fear of attempts of the minorities to separate, a fear that the territorial integrity of the state should be infringed and that the state borders that were hope to remain ever-lasting should be changed. It is regrettable that the Hungarian state that used to excel at ethnic-linguistic tolerance from the times of St. Stephen until the 19<sup>th</sup> century, submitting to the spirit of the age and *complying with the illusion of the French nation-state idea*, made a *mistake by denying* (among others) *the ethnic-territorial autonomy requests of the minorities*, that resulted in the estrangement of the minorities followed by their separation after the first world war, and, as a final outcome, in the dissolution of the thousand-year-old Hungarian state.

At the end of 1918, on the territory of the multi-ethnic Habsburg Empire *new multi-ethnic, middle-sized "nation-states" were created*, the borders of which had been drawn in a way that was disadvantageous for Hungary and thus several millions of Hungarians mainly in the border regions fell under their supremacy. In order to protect their territorial integrity the neighbours of Hungary did not only *deny the autonomy requests of the Hungarian minorities* treated as third-rate minorities, but also *those of their "fellow-nations"* (e.g. Slovaks, Rusyns, Croats) considered as second-rate minorities.

In the period between 1938 and 1944, the *Third Reich* (in order to reach its conquering aims) made use of the desperation of the nations and minorities in the Carpathian Basin that were suppressed between the two world wars and it *successfully applied* the ancient Roman principle of *"divide et impera"*. It repelled the countries of the formerly ruling nations (Czechs, Romanians, Serbs) to their ethnic core areas with the new boundaries, *"donated independence"* to the *Slovaks and Croats* and *allowed the Hungarians to unite their ethnic territory*, that is approved of the *re-annexation* of the territories populated by Hungarians that were lost in 1919.

In the countries of the Carpathian Basin (except for Austria) that came under the *influence* (*mainly military occupation*) of the Soviet Union after the second world war, Soviet-type communist regimes were built, which made it *impossible* for the following decades (in a general anti-minority atmosphere) to establish an actual *territorial self-governance*. The *forced migrations* between 1944 and 1950 already pointed in this direction, which basically transformed the ethnic structure of the region by *removing the Germans* almost entirely, *weakening the Hungarian minorities* and colonising mainly Slovaks, Ukrainians, Russians, Romanians and Serbs in great masses. In the decades of socialism only *Vojvodina* in Serbia (1945–1989) and the *Hungarian Autonomous Region* in Romania (under Soviet pressure, between 1952 and 1960–68) can be mentioned as *examples* of permanent and temporary *territorial autonomies*, respectively.

During the years of the *Yugoslav wars*, there was a short period of territorial autonomy and independence in the case of the *Serbian Krajina*, which sank irrecoverably into history in 1995. After the years of the political transition, the significant *Hungarian minorities* of the Carpathian Basin have *elaborated on their autonomy concepts* that typically consist of three steps. Within these frameworks they directly articulated and frequently submitted as bills their *notion of territorial self-governance*, which was *immediately* (and in certain cases repeatedly) *rejected by the Slovakian, Ukrainian, Romanian and Serbian parties*.

Because of the *shocking effects of the socioeconomic systemic change* (1990–) and the *world economic crisis* (2008–), the *lack of welfare*, the *increasing social polarisation*, the disappearance of the former strong central power, the *lack of a democratic civil society*, the *existence of populous ethnic and national minorities* and some *bitter historical memories*, the *politics frequently turns to nationalism as a weapon* in the countries of the Carpathian Basin. *Nationalist powers frequently provoke minorities*, especially if they are large in number and live on a relatively continuous ethnic territory in order *to prove that minorities mean a (mostly irredentist) danger*. As a result of the economic and political difficulties, the *governments* in question make *attempts at centralising the state functions rather than at devolution the power* and they, especially, *oppose establishing ethnic based territorial autonomies*, which the titular nations conceive to be overt attacks on the territorial integrity of the state. In this respect the lessons learnt from unsuccessful examples (e.g. Kosovo, Abkhasia, Karabah) are emphasised over successful, positive European ones.

The geographical and demographical conditions of an ethnic based territorial self-governance are available in the case of most of the settlements of Hungarian national communities in Slovakia, Transcarpathia, Transylvania (Székely Land and Partium) and Vojvodina (North Bačka). It seems, however, that for the time being, due to the reasons outlined above, both short-term and medium-term political conditions are missing, even in the case of attempting to realise ethnic based associations of local self-governments (municipalities) of minorities.

#### REFERENCES

- Ackrén, M. 2009. Conditions for Different Autonomy Regimes in the World. Åbo, Åbo Akademi University Press.
- BAKKER, E. 1997. *Minority conflicts in Slovakia and Hungary?* Capelle a/d IJssel, Labyrint Publication.
- BALETIĆ, Z., ESTERAJHER, J., JAJČINOVIĆ, M., KLEMENČIĆ, M., MILARDOVIĆ, A., NIKIĆ, G. and Višnar, F. 1994. *Kroatien zwischen Aggression und Frieden*. Zagreb, AGM.
- BÁNKI-MOLNÁR, E. 2005. A jászkun autonómia (The Jassic-Cuman autonomy). Dél-Alföldi Évszázadok 22.
- BÁRDI, N. 2004. Javaslatok, modellek az erdélyi kérdés kezelésére (A magyar elképzelések, 1918–1940) (Proposals, models to manage the Transylvanian issue [The Hungarian conceptions, 1918–1940]). Magyar Kisebbség 9. (1–2): 329–376.
- BÁRDI, N. 2008. A romániai magyar kisebbség helyzetének változásai, társadalmi, kulturális önszerveződésének eredményei (Changes of the situation, results of the social, cultural self-organisation of the Hungarian minority in Romania). In *Kisebbségi magyar közösségek a 20. században*. Eds. BÁRDI, N., FEDINEC, Cs. and SZARKA, L. Budapest, Gondolat Kiadó – MTA Kisebbségkutató Intézet, 330–339.
- BENEDIKTER, T. 2009. The World's Modern Autonomy Systems. Concepts and Experiences of Regional Territorial Autonomy. Bolzano, Institute of Minority Rights EURAC Research.
- BOGNÁR, Z. ed. *Romániai autonómia-elképzelések 1989 után* (Autonomy conceptions in Romania following 1989). www.adatbank.ro/belso.php?alk=48&k=5
- BOTLIK, J. 2005. *Közigazgatás és nemzetiségpolitika Kárpátalján I–II*. (Public administration and minority politics in Subcarpathia). Nyíregyháza.
- BOTLIK, J. and DUPKA, GY. 1993. *Magyarlakta települések ezredéve Kárpátalján* (Millennium of the Hungarian-populated settlements in Subcarpathia). Ungvár–Budapest, Intermix.
- BOTTONI, S. 2008. Sztálin a székelyeknél. A Magyar Autonóm Tartomány története, 1952– 1960 (Stalin at the Székelys. History of the Hungarian Autonomous Region, 1952–1960). Csíkszereda, Pro-Print.
- CZIBULKA, Z., HEINZ, E. and LAKATOS, M. 2004. *A magyarországi németek kitelepítése és az 1941. évi népszámlálás* (The deportation of the Germans of Hungary and the census in 1941). Budapest, Központi Statisztikai Hivatal.
- CZOERNIG, K. 1857. Ethnographie der Oesterreichischen Monarchie. II. Band. Wien.
- CSAPÓ, I.J. 2003. 2.2. Memorandum Tervezet A Romániai Magyar Nemzeti Közösség Belső Önrendelkezéséről, 1992 (Memorandum plan on the Internal Self-determination of the Hungarian National Community in Romania, 1992). In *Autonómiák és autonómia törekvések*, Ed.: CSAPÓ, I.J. 262–274.
- Csuka, J. 1995. *A délvidéki magyarság története 1918–1941* (History of the Hungarians in Yugoslavia 1918–1941). Budapest, Püski.
- Csutak, I. 2007. Új? Régi? Jó? (New? Old? Good Regions?) Csíkszereda, Alutus.
- DAKIĆ, M. 1994. The Serbian Krayina. Historical Roots and Its Birth. Knin, Iskra.
- ĐORĐEVIĆ, J. 1861. *Karta Bačke, Srema i Banata sa predloženima od blagoveštenskoga sabora za Vojvodinu Srbsku* (Map of Bačka, Srem and Banat with the proposals of the Parlament of the Serbian Vojvodina). Novi Sad, N. Fux.

- DURAY, M., KVARDA, J. and ORISKÓ, N. 1994. A nemzetállam és demokratikus ellenszere (The nation-state and its democratic remedy). Pozsony/Bratislava, Együttélés-Spolužitie,.
- EDVI, I.A. and HALÁSZ, A. 1920. La Hongrie économique en cartes The Economies of Hungary in Maps – Magyarország gazdasági térképekben. Budapest.
- EGYED, Á. 2006. A székelyek rövid története a megtelepedéstől 1918-ig (Short history of the Székelys from their settling until 1918). Csíkszereda, Pallas-Akadémia Kiadó.
- ELEKES, T. 2011. Székelyföld közigazgatás-földrajzi változásai a 13. századtól napjainkig (Changes in the administrative geography of Székelyland since the 13<sup>th</sup> century). *Földrajzi Közlemények* 135. (4): 415–429.
- ENDES, M. 1935. *Erdély három nemzete és négy vallása autonómiájának története* (History of the autonomy of the three nation and four religion of Transylvania). Budapest.
- ÉRSZEGI, G. 2004. The Andreanum. The first known legal framework of regional self-administration, SENCE. Budapest, J. v. Komlossy.
- FAZEKAS, M. 2009. Délvidéki és felvidéki autonómia a XX. század utolsó évtizedében. Lehetőség vagy ábránd? (Autonomy in Vojvodina and Slovakia in the last decade of the 20<sup>th</sup> century. Possibility or illusion?). In *Kisebbségi autonómia-törekvések Közép-Európában – a múltban és a jelenben*. Ed.: KUPA, L. Pécs, PTE–Bookmaster Kft., 163–169.
- FEDINEC, Cs. 2001. Kárpátaljai autonómia-koncepciók 1918–1944 között (Autonomy conceptions in Subcarpathia between 1918 and 1944). *Kisebbségkutatás* 11. (3): 450–469.
- FEDINEC, Cs. 2002. *A kárpátaljai magyarság történeti kronológiája, 1918–1944* (Historical chronology of Hungarians in Subcarpathia, 1918–1944). Galánta–Dunaszerdahely, Fórum Intézet–Lilium Aurum.
- FEKETE NAGY, A. 1934. A Szepesség területi és társadalmi kialakulása (Territorial and social formation of Szepes [(Zips, Spiš] county). Budapest.
- FEKETE NAGY, A. and Маккаї, L. eds. 1941. Documenta historiam Valachorum in Hungaria illustrantia usque ad annum 1400 p. Christum. *L'études sur L'Europe Centre-Orieantale* 29. Budapest.
- FODOR, F. 1942. A Jászság életrajza (Biography of Jassic Land). Budapest, Szent István Társulat.
- FOGARASI, Z. 1944. A népesség anyanyelvi, nemzetiségi és vallási megoszlása törvényhatóságonkint 1941-ben (The population by the mother tongue, ethnicity and religion in the municipalities of Hungary in 1941). *Statisztikai Szemle* 1–3. 1–20.
- GÁBRITY MOLNÁR, I. 2009. Kisebbségi autonómia-törekvések a Vajdaságban (Autonomy aspirations of minorities in Vojvodina). In *Kisebbségi autonómia-törekvések Közép-Európában* – a múltban és a jelenben. Ed. KUPA, L. Pécs, PTE – Bookmaster Kft. 117–129.
- GERENCSÉR, B. and JUHÁSZ, A. 2001. *A kisebbségi autonómia. Működő modellek, magyar elképzelések* (The minority autonomy. Operating models, Hungarian conceptions). Budapest.
- GHAI, Y. ed. 2002. Autonomy and Ethnicity: Negotiating Competing Claims in Multi-Ethnic States. Cambridge, Cambridge University Press.
- GYÁRFÁS, I. 1870–1885. *A jász-kunok története I–IV*. (History of the Jassic-Cuman people I–IV.). Kecskemét–Szolnok–Budapest.
- Györffy, Gy. 1939. *Besenyők és magyarok* (Pechenegs and Hungarians). Budapest, Kőrösi Csoma Archívum.
- HALÁS, M. and KLAPKA, P. 2012. Contribution to regional division of Slovakia based on the application of Reilly's model. *Hungarian Geographical Bulletin* 61. (3): 237–255.
- HAMBERGER J. 2008. A magyar kisebbség jogi-politikai helyzete Szlovákiában 1989 novembere után (Legal and political situation of the Hungarian minority in Slovakia fol-

lowing November 1989). In *Kisebbségi magyar közösségek a 20. században*. Eds. Bárdi, N., Fedinec, Cs. and Szarka, L. Budapest, Gondolat Kiadó – MTA Kisebbségkutató Intézet, 340–345.

- HANZÓ, L. 1941. Az erdélyi szász önkormányzat kialakulása (Formation of the Transylvanian Saxon autonomy). In Értekezések a M. Kir. Horthy Miklós Tudományegyetem Magyar Történelmi Intézetéből, Szeged.
- НЕGEDIŠ, A. and ČOBANOVIĆ, K. 1991. *Demografska i agrarna statistika Vojvodine* 1767–1867 (Demographic and agrarian statistics of Vojvodina 1767–1867). Novi Sad, Filozofski Fakultet u Novom Sadu, Institut za istoriju.
- JORDAN, P. 2010. Verwaltungsgliederung Mittel- und Südosteuropas 2007. In Atlas Ost- und Südosteuropa 5.4-G.10. Wien, ISR ÖAW.
- KATUS, L. 1993. Egy kisebbségi törvény születése. Az 1868. évi nemzetiségi törvény évfordulójára (Birth of a minority law. To the anniversary of the Hungarian Minority Law of 1868). Regio 4. (4): 99–128.
- Katus, L. 2002. Nemzetiségi kérdés, nemzetiségi politika 1848–1849-ben (Nationality issue, nationality politics in Hungary in 1848–49). *Kisebbségkutatás* 11. (1): 66–76.
- Кемény, G.G. 1952. *Iratok a nemzetiségi kérdés történetéhez Magyarországon a dualizmus korában* (1867–1918) (Documents to the history of the minority issue in Hungary during the Austro–Hungarian dualism, 1867–1918). Budapest, Tankönyvkiadó.
- KLEMENČIĆ, M. 1992. Trojednica s BiH. Državnost i granice (2) (Croatia–Slavonia–Dalmatia with Bosnia and Herzegovina. Statehood and borders). Novi Vjesnik CIII. 16053. 1992.06.01.
- Kocsis, K. 1993. Jugoszlávia. Egy felrobbant etnikai mozaik esete. Az etnikai konfliktusok történetiföldrajzi háttere a volt Jugoszlávia területén (Yugoslavia. The case of an exploded ethnic mosaic. Historic-geographic background of the ethnic conflicts on the territory of the former Yugoslavia). Budapest, Teleki László Alapítvány.
- Kocsis, K. 2002. A közigazgatási térfelosztás változásai a mai Szlovákia területén a XX. században (Changes of the administrative division on the present-day territory of Slovakia in the 20<sup>th</sup> century). In *"Ahol a határ elválaszt" Trianon és következményei a Kárpátmedencében*. Ed. Pásztor C. Balassagyarmat, Nógrád Megyei Levéltár, 131–153.
- KOCSIS, K. 1992. Changing ethnic, religious and political patterns in the Carpatho-Balkan area. In New perspectives in Hungarian geography. Eds. KERTÉSZ, Á. and KOVÁCS, Z. Studies in Geography in Hungary 27. Budapest, Akadémiai Kiadó, 115–142.
- Kocsis, K. 1999. Die ethnische Struktur in den Grenzräumen der karpatho-pannonischen Region. In *Bevölkerungstransfer und Systemwandel. Ostmitteleuropäische Grenzen nach dem Zweiten Weltkrieg*. Hrsg. SCHULTZ, H. Berlin, Verlag Arno Spitz GmbH., 69–104.
- KORHECZ, T. 2009. *Otthonteremtőben a szülőföldön* (Making home in the motherland). Novi Sad, Fórum.
- KORHECZ, T. 2010. Magyar autonómia Szerbiában. A programcéltól a hatályos törvényig (Hungarian autonomy in Serbia. From the political goal until the existing law). Pro Minoritate 2010. Spring, 67–73.
- KRISTÓ, GY. 2003. Early Transylvania (895–1324). Budapest, Lucidus.
- Lőккös, J. 2000. Trianon számokban (The Treaty of Trianon in figures). Budapest, Püski.
- MACARTNEY, C.A. 1937. Hungary and her successors. The Treaty of Trianon and its consequences 1919–1937. London–New York–Toronto, Oxford University Press.
- MESTER, M. 1936. Az autonóm Erdély és a román nemzeti követelések az 1863–64. évi nagyszebeni országgyűlésen (The autonomous Transylvania and the Romanian national claims at the parliament of Nagyszeben [Hermannstadt, Sibiu] in 1863–64). Budapest.

- MICHNIAK, D. 2006. Zázemia vybraných centier dochádzky do zamestnania v roku 2001 (Hinterlands of selected commuting centres, 2001). In *Atlas obyvateľstva Slovenska*. Bratislava, Univerzita Komenského.
- MOLNÁR, J. 1992. Területi-közigazgatási felosztás Erdélyben, 1876–1968. (Territorial-administrative division in Transylvania, 1876–1968). *Korunk* 3. (9): 88–97.
- MOLNÁR, M. 2009. Felvidéki magyar autonómia-törekvések (Hungarian autonomy aspirations in Slovakia). In Kisebbségi autonómia-törekvések Közép-Európában – a múltban és a jelenben. Ed. KUPA, L. Pécs, PTE – Bookmaster Kft., 170–180.
- Müller, G.E. 1928. Die sächsische Nationsuniversität. Verein für Siebenbürgische Landeskunde. Hermannstadt.
- ORISKÓ, N. 1993. *Magyarok által lakott községek és városok Szlovákiában* (Communes and towns inhabited by Hungarians in Slovakia). Bratislava, Együttélés-Coexistence.
- OSZTAPEC, J. 2010. Politikai folyamatok Kárpátalján (1991–2009) (Political processes in Transcarpathia, 1991–2009). In Kárpátalja 1919–2009 történelem, politika, kultúra. Eds. FEDINEC, Cs. and VEHES, M. Budapest, Argumentum – MTA Etnikai-nemzeti Kisebbségkutató Intézete, 377–392.
- Az önkormányzat az önrendelkezés alapja. A szlovákiai magyar választott képviselők és polgármesterek országos nagygyűlésének hiteles jegyzőkönyve (Self-government is the basis of the selfdetermination. Minutes of the general assembly of the elected Hungarian members of the Slovakian parliament and of the Hungarian mayors of Slovakia). Komárom, 8 January 1994. Komárno/Komárom, Komáromi Lapok – Szinnyei Kiadó.
- PALÓCZI НОRVÁTH, A. 1989. *Besenyők, kunok, jászok* (Pechenegs, Cumans and Jassic people). Budapest, Hereditas.
- PAN, C. and Pfeil, B.S. 2003. *National Minorities in Europe: Handbook, Vol. 1*. Vienna, Braumüller ETHNOS.
- Pop, I. 2005. *Dějiny Podkarpatské Rusi v datech* (History of Subcarpathia in dates). Praha, Nakladelstvi Libri.
- Ríz, Á. 2000. Az 1990 után született autonómia-koncepciók összehasonlítása (Comparison of the autonomy concepts of the period 1990–2000). *Korunk* 3. XI. (2): 81–86.
- Rónai, A. 1937. A nemzetiségi kérdés területi megoldásai (Territorial solving of the minority issue). *Magyar Szemle* 31. (3): 201–209.
- RÓNAI, A. 1989. Térképezett történelem (History in maps). Budapest, Magvető.
- SALAT, L. 2004. Autonómiák évadja Erdélyben (Season of the autonomies in Transylvania). *Krónika* VI. 6. Jan. 10–11, 2004.
- SCHNEIDER, Á. 1941. A visszafoglalt délvidéki terület. Népességi és gazdasági áttekintés (Territory reannexed from Yugoslavia. A demographic and economic overview). *Statisztikai Szemle* 11. 767–786.
- SILBER, L. and LITTLE, A. 1995. The death of Yugoslavia. London, Penguin Books BBC Books.
- STARK, T. 1989. *Magyarország második világháborús embervesztesége* (Population losses of Hungary during the second world war). Budapest, MTA Történettudományi Intézet.
- STRUGAR, V. 1976. *Jugoslavija: federacija i republika* (Yugoslavia: federation and republic). Beograd, Narodna knjiga.
- SURÁNYI, Z. 2001. "Mindannyian akarjuk, de..." Autonómiaviták a Vajdaságban (All of us want, but... Debates on autonomy in Vojvodina). Beszélő 6. (9): http://beszelo.c3.hu/ cikkek/%E2%80%9Emindannyian-akarjuk-de%E2%80%9D
- Szabó P.Z. 1945. *Horvátország és mai részei a magyar történelemben* (Croatia and actual parts in the Hungarian history). Földrajzi Zsebkönyv, Budapest, Magyar Földrajzi Társaság, 210–233.

- SZÁDECZKY KARDOSS, L. 1927. *A székely nemzet története és alkotmánya* (History and constitution of the Székely nation). Budapest.
- Szarka, L. 1990. A méltányos nemzeti elhatárolódás lehetősége 1918 végén (Possibility of a fair national separation at the end of 1918). *Regio* 1. (1): 49–65.
- Szarka, L. 2008a. A történeti Magyarország felbomlása: katonai akciók, demarkációs vonalak (Dissolution of the historical Hungary: military actions, demarcation lines). In *Kisebbségi magyar közösségek a* 20. *században*. Eds. Bárdi, N., Fedinec, Cs. and Szarka, L. Budapest, Gondolat Kiadó – MTA Kisebbségkutató Intézet, 14–21.
- Szarka, L. 2008b. Útkeresés, önszerveződés a rendszerváltás éveiben (1989–1991) (Seeking ways and means, self-organisation in the period of 1989–1991). In *Kisebbségi magyar közösségek a 20. században*. Eds. Bárdi, N., Fedinec, Cs. and Szarka, L. Budapest, Gondolat Kiadó – MTA Kisebbségkutató Intézet, 320–329.
- Szász, Z. 1988. Kormánypolitika és nemzetiségek (Government policy and the minorities). In *Magyarok a Kárpát-medencében*. Ed. GLATZ, F. Budapest, Pallas, 175–180.
- SZILÁGYI, F. 2010. Az új román területi közigazgatás lehetséges elvi alapjai (Possible fundamental principles of the new Romanian territorial-administrative division). Magyar Kisebbség New Sery XV. (3–4) (57–58): 225–246.
- SZILÁGYI, F. and CSOMORTÁNYI, I. 2010. *Önrendelkezés a Partiumban* (Autonomy in North-west Romania). Oradea (Nagyvárad), Partium Kiadó.
- Szvaткó, P. 1937. Svájci példa. A három magyar kanton (The Swiss example. The three Hungarian canton). Új Szellem 9. pp. 20–21.
- THIRRING, L. 1939. A visszatért kárpátaljai területen végrehajtott népösszeírás előzetes eredményei (Preliminary results of the population census completed on the returned Subcarpathian territory). *Statisztikai Szemle* 8. 939–950.
- THIRRING, L. 1940. A visszacsatolt keleti terület. Terület és népesség (The reannexed eastern territory /North Transylvania. Territory and population). *Statisztikai Szemle* 8–9. 662–679.
- VARGA, E.Á. 1992. *Népszámlálások a jelenkori Erdély területén* (Censuses on the contemporary territory of Transylvania). Budapest, Regio MTA Történettudományi Intézet.
- VINCZE, G. 1994. A romániai magyar kisebbség történeti kronológiája, 1944–1953. (Historical chronology of Hungarian minority in Romania, 1944–1953). Budapest–Szeged, TLA–JATE.
- WEILGUNI, W., SUPPAN, A., HEUBERGER, V. and KOCH, K. 1991. Die Wahlen des Jahres 1990 in Mittel-, Ost- und Südosteuropa. In Atlas Ost- und Südosteuropa 6.1-G.3. Wien, ÖOSI.
- ŽUDEL, J. 1984. *Stolice na Slovensku* (Counties on the present-day territory of Slovakia). Bratislava, OBZOR.